COUNTY OF SAN MATEO PLANNING AND BUILDING DEPARTMENT

DATE: September 19, 2024

TO: Zoning Hearing Officer

FROM: Planning Staff

SUBJECT: Consideration of a Use Permit Renewal with Amendment and a Coastal Development Permit, pursuant to Sections 6512.6 and 6328 of the County Zoning Regulations, and Architectural Review Exemption, pursuant to Section 261 of California Streets and Highways Code to allow the continued operation of a wireless telecommunications facility including modifications to remove and relocate antennas and equipment from an existing 198-foot guy tower to an existing 149-foot guy tower, an expansion of ground equipment lease area, addition of a prefabricated equipment shelter, and a new diesel emergency generator. The project is appealable to the California Coastal Commission.

County File Number: PLN2003-00505 (New Cingular Wireless PCS, LLC)

PROPOSAL

The project applicant is seeking a Use Permit Renewal and Amendment to allow for the continued operation of a wireless telecommunication facility, and the following modifications: removing existing antennas and related equipment from existing 198-foot tower (Tower 1) to an existing 149-foot tower (Tower 2), located approximately 400 feet to the southwest. This transfer of equipment to Tower 2 involves 12 panel antennas, 2 antenna mounts, 9 remote radio units (RRU's), and other minor equipment. All necessary power and fiber optic lines for the new antennas will be placed underground, and Tower 1 will remain once equipment is removed and continue to operate with no further changes proposed. Additionally, a 287-sq. ft. lease area expansion of the existing ground equipment lease area adjacent to Tower 1 is proposed, expanding from 281.875 sq. ft. to 568.875 sq. ft. in total. This expansion includes a removal of 3 cabinets and related equipment, and replacement with a prefabricated equipment shelter, a cabinet mounted shelter, GPS antenna, and related equipment. This proposed equipment will be screened with additional fencing to maintain visual quality of ground-level equipment area.

RECOMMENDATION

That the Zoning Hearing Officer approve the Use Permit Renewal with Amendment, County File Number PLN2003-00505, by making the required findings and adopting the conditions of approval listed in Attachment A.

BACKGROUND

Report Prepared By: Samuel Becker, Project Planner

Applicant: Melissa Gonzalez of New Cingular Wireless PCS, LLC (AKA AT&T Mobility)

Owner: Seahawk Ranch Corporation

Public Notification: Ten (10) day advanced notification for the hearing was mailed to property owners within 300 feet of the project parcel and a notice for the hearing posted in a newspaper (San Mateo County Times) of general public circulation.

Location: 1 Meyn Road, San Gregorio

APN: 066-310-220

Size: 200 acres

Existing Zoning: Planning Agricultural District/Coastal Development District (PAD/CD)

General Plan Designation: Agriculture

Local Coastal Plan Designation: Agriculture

Sphere-of-Influence: None

Williamson Act: None- Not a Williamson Act contracted parcel.

Existing Land Use: Various- Including existing wireless telecommunications and radio facilities, agricultural uses (grazing, etc.),

Water Supply: No water supply is required for this use and proposal.

Sewage Disposal: No sewage disposal is required for this use and proposal.

Flood Zone: Zone X (area of minimal flooding), Community Panel Number: 06081C0268F, effective date August 2, 2017.

Environmental Evaluation: Categorically exempt pursuant to Section 15301, Class 1 of the California Environmental Quality Act Guidelines (Continued operation of and Minor alterations to existing facilities).

Setting: The project site is located to the west of Cabrillo Highway, south of the city of Half Moon Bay. The project site consists of an open, grass field with telecommunication facilities and radio transmission equipment (e.g. guy towers, telecommunication poles, antennas, and other radio communication devices). The site is known as an "antenna farm", owned by Seahawk Ranch, the "farm" consists of approximately 30 communication towers/poles ranging in height from 50 to 200 feet. This facility is surrounded by grazing and other basic agricultural uses. The towers which are part of this proposal are located on the western portion of the parcel, more than half a mile from Cabrillo Highway.

Chronology:

<u>Date</u>		Action
March 29, 2004	-	Original Use Permit approved
January 12, 2006	-	Use Permit Admin Review
March 17, 2008	-	Use Permit Admin Review
July 6, 2010	-	Use Permit Renewal
April 19, 2012	-	Zoning Hearing Officer approved Use Permit Renewal with modifications.
November 19, 2018	-	Zoning Hearing Officer approved Use Permit Amendment to remove and replace antennas from existing 198-foot tower to adjacent, existing 198-foot tower.
February 2, 2024	-	Application received for Use Permit Renewal, Amendment to remove and replace antennas and related equipment from existing 198-foot tower to adjacent 149-foot tower, expansion of ground equipment area, and addition of a 30-kW standby, diesel generator to the equipment area. The generator qualified for streamlined review as a minor modification, meeting the criteria of AB2421.
July 5, 2024	-	Application Deemed Complete; Referrals completed.
September 19, 2024	-	Zoning Hearing Officer Meeting

DISCUSSION

A. <u>KEY ISSUES</u>

1. Conformance with the General Plan

The proposed Use Permit amendment is to remove and replace a set of panel antennas from existing 198-foot tower (Tower 1) to an existing 149-foot tower (Tower 2). The proposed project conforms to the policies of the San Mateo County General Plan with specific discussion of the following policies:

a. <u>Chapter 4- Visual Quality</u>

The project continues to conform with the applicable General Plan policies for Visual Quality as the facility will largely remain as currently constructed, with the exception of proposed amendment to transfer antennas and related equipment to another tower in proximity and the enlarged ground-level equipment space. The changes described and reflected in submitted renewal plans have not yet been installed but have been reviewed to confirm that the proposed changes are negligible regarding visual impact and maintaining the condition of approval that antennas and ground level equipment area, and its related screening equipment, maintain the color/design of equipment from previously approved renewal in order to continue to minimize visibility of the changes to site and its newly proposed equipment.

Policy 4.20 (*Utility Structures*) specifically discusses reducing the adverse visual impact of utility structures and Policy 4.21 (*Scenic Corridors*) discusses the management and appearance of development in order to enhance the visual quality of scenic corridors. The proposed antennas will be located high up on Tower 2, which is approximately 49 feet shorter in height than Tower 1 and will lower the overall placement height of antennas and related equipment and will be painted a neutral gray-white color, similar to antennas on adjacent towers. Given the distance that the antennas will be viewed from Cabrillo Highway (over a 1/2 mile away), the antennas' relatively small size and their color (when viewed against the open sky background), it is staff's position that the antennas will be nominally visible from the Highway and thus will not conflict with the above-cited policies.

b. Chapter 7- General Land Use

The project is consistent with Policy 9.2 (*Land Use Objectives for Rural Service Centers*) as the proposal is concentrating development on an already-existing cell site in order to minimize impact upon

surrounding resources and continue to provide a valuable service to the area by filling in service gaps that may exist. Continuing the use on this site meets the land use objectives for the area and eliminates the need to introduce this use at a new location.

2. <u>Compliance with the Local Coastal Program (LCP)</u>

The project site is located within the Coastal Zone and the approval of the original Use Permit included a Coastal Development Permit. The existing facility was found to be compliant with the applicable policies of the LCP (8.5a and 8.23) at the time of its original approval and subsequent modifications remain consistent.

3. <u>Compliance with Zoning Regulations</u>

The project site is located in the Planned Agricultural District (PAD) Zoning District. While the Planned Agricultural District does not specifically list cellular facilities as allowable uses, Section 6500 of the Zoning Regulations allows communications facilities in any zoning district upon issuance of a use permit, if the proposed project complies with the zoning regulations for that district. The existing facility was previously determined to conform with the applicable development criteria set forth by the County Zoning Regulations for the PAD District for non-agricultural development. The proposed modifications do not impact this initial determination and given the relatively minor nature of the modifications; issuance of a new PAD permit is not required.

4. <u>Compliance with Wireless Telecommunication Facilities Ordinance (WTF)</u>

a. <u>Development and Design Standards</u>

Section 6512.2 of the WTF ordinance discusses location, minimizing visual impacts, maximum height, and future co-location of wireless facilities. The project area is located within the Cabrillo Highway State Scenic Corridor. Although the project site is located on the west side of Cabrillo Highway with the towers approximately 1/2 a mile from view from that public road, the facility is not visually obtrusive and relocation of antennas and related equipment to a smaller existing tower, while maintaining color and other screening methods, ensures that the project will not result in any new visual impacts. The proposed expanded lease area is at ground level immediately adjacent to the existing lease area and maintains the long distance from Cabrillo Highway. Additionally, the expanded lease area will be screened by a fenced enclosure to match the existing fencing. The proposed equipment shelter will further reduce visibility of new equipment and reduce any potential visual clutter. The relocation of the existing

equipment to another existing radio tower minimizes disruption and conversion of agricultural lands in the area. The panel antennas will have a negligible visual impact as discussed previously.

b. <u>Performance Standards</u>

The project is in compliance with Sections 6512.2 and 6512.5 of the WTF Ordinance, as the existing facility has maintained a valid FCC license. The existing facility is unlit, has obtained building permits for all modifications, has road access, has maintained the appearance of the facility as conditioned and approved by the original approval, and operates at frequencies and power levels that comply with all FCC guidelines.

5. Conformance with Use Permit Findings

In order to approve the subject Use Permit Renewal and Amendment, the Zoning Hearing Officer must make the following findings:

a. That the establishment, maintenance and/or conducting of the use will not, under the circumstances of the particular case, result in a significant adverse impact to coastal resources, or be detrimental to the public welfare or injurious to property or improvements in the neighborhood.

The subject antenna facility has been in operation since 2003, has not resulted in any adverse impacts to coastal resources, and has not resulted in any adverse impacts to the surrounding area. The radio frequency analysis submitted with this Use Permit renewal and amendment application indicates that the facility continues to comply with the FCC's current prevailing standards for limiting human exposure to Radio Frequency energy, aided by the tower's location being a long distance from any publicly accessible areas. Additionally, as this is an unmanned communication facility, the operation does not create additional traffic, noise, or intensity of use of the property.

b. That the telecommunication facilities are necessary for the public health, safety, convenience, or welfare of the community.

Staff found that the continued operation of the existing cellular facility at this location will allow for continued cellular communication coverage for private citizens and businesses. The existing wireless telecommunication facility has been in existence for many years and the community has come to rely on the coverage provided by this site. The site facilitates both routine daily conversation but also communication services in emergency situations.

6. <u>Conformance with Conditions of Last Use Permit Approval</u>

Staff has reviewed the most recent Use Permit conditions of approval for this permit, an amendment approved April 18, 2019, and has determined that the project is in compliance with all previous conditions. Given the modifications, all conditions remain with the exception that all new equipment and fencing be painted to match existing development and maintain color conformance.

B. ENVIRONMENTAL REVIEW

That the proposed Use Permit Renewal and Amendment are categorically exempt pursuant to Section 15301, Class 1 of the California Environmental Quality Act Guidelines (Continued operation of and Minor alterations to existing facilities).

C. <u>REVIEWING AGENCIES</u>

Building Inspection Section Coastside Fire Protection District Environmental Health Services California Coastal Commission

ATTACHMENTS

- A. Recommended Findings and Conditions of Approval
- B. Location Map
- C. Plans
- D. Photosims

County of San Mateo Planning and Building Department

RECOMMENDED FINDINGS AND CONDITIONS OF APPROVAL

Permit or Project File Number: PLN2003-00505

Hearing Date: September 19, 2024

Prepared By: Samuel Becker, Project Planner

For Adoption By: Zoning Hearing Officer

RECOMMENDED FINDINGS

Regarding Environmental Review, Find:

1. Categorically exempt pursuant to Section 15301, Class 1 of the California Environmental Quality Act Guidelines (Continued operation of and Minor alterations to existing facilities).

Regarding the Coastal Development Permit, Find:

- 2. That the project, as described in the application and accompanying materials required by Section 6328.7 and as conditioned in accordance with Section 6328.14, conforms with the plans, policies, requirements, and standards of the San Mateo County Local Coastal Program with regard to the protection of agricultural and visual resources. The proposed panel antennas of the subject cellular facility are not readily visible, due to their small size and distance from the Highway, and because of the concentration of existing and proposed development on this parcel, staff believes the addition of the proposed antennas to Tower 2 will have both minimal visual impact and minimal impact on agricultural resources.
- 3. Where the project is located between the nearest public road and the sea, or the shoreline of Pescadero Marsh, that the project is in conformity with the public access and public recreation policies of Chapter 3 of the Coastal Act of 1976 (commencing with Section 30200 of the Public Resources Code). The project is exempt from providing public access because it does not change the existing intensity, height, or bulk of the underlying radio tower. The project does not affect public access or encroach towards the sea.
- 4. That the project conforms to specific findings required by policies of the San Mateo County Local Coastal Program, particularly with regard the to visual resources and public access policies. The project is less visible from both State and County Scenic Roads (Cabrillo Highway) and public viewpoints as reasonably

possible because the antennas are proposed to be transferred to an existing tower that is smaller in size and will even further reduce visual impacts from publicly-accessible areas.

Regarding the Use Permit, Find:

- 5. That the establishment, maintenance, and/or conducting of the use, as conditioned, will not, under the circumstances of the particular case, result in a significant adverse impact to coastal resources or be detrimental to the public welfare or injuries to property or improvements in said neighborhood because the visual impact is minimal, and the project will not generate additional traffic, noise or intensity of use on the property. The radio frequency and electromagnetic emission are below the maximum permissible exposure as stipulated by the Federal Communications Commission (FCC).
- 6. That the proposed project is necessary for the public health, safety, and convenience or welfare because the FCC has established the desirability and need for a wireless telephone service to facilitate communication between mobile units and wire-dependent telephones, and the existing system supports that service. Additionally, the project provides the capacity of wireless services in the area that residents have come to expect during the times of standard day to day usage, emergencies, and in the event of natural disasters.

RECOMMENDED CONDITIONS OF APPROVAL

Current Planning Section

- 1. This approval applies only to the proposal, documents and plans described in this report and submitted to and approved by the Zoning Hearing Officer on February 2, 2024. Minor revisions or modifications to the project may be approved by the Director of Planning and Building if they are consistent with the intent of and in substantial conformance with this approval.
- 2. The Use Permit shall be valid for a period of ten years from the date of approval, September 19, 2034. The applicant shall apply for renewal of the Use Permit and pay applicable renewal fees six months prior to expiration.
- 3. Any change in use or intensity shall require an amendment to the Use Permit. Amendment to this Use Permit requires an application for amendment, payment of applicable fees, and consideration at a public hearing.
- 4. The applicant shall maintain approval from the FCC and the CPUC with regard to the operation of this facility. The applicant, upon request by the Planning Department, shall submit proof of approval. If these approvals are ever revoked, the applicant shall inform the Director of Planning and Building of the revocation, at which time an administrative review will commence.

- 5. The applicant shall maintain the approved color scheme from previous Conditions of Approval associated with the last Use Permit Renewal approved April 19, 2012, including, but not limited to, painting proposed antennas a neutral gray-white color, and painting ground-level equipment and fencing/screening the approved green color. If any modifications are made to the site, including the addition of new equipment and fencing, a building permit shall be issued prior to construction.
- 6. The facility shall maintain compliance with the performance standards contained with the County's Wireless Telecommunication Facilities Ordinance.

Building Inspection Section

- 7. The applicant shall apply for and obtain a building permit from the Building Inspection Section prior to the commencement of any physical changes to the facility.
- 8. Prior to building permit issuance, the applicant shall consult with Bay Area Air Quality Management District (BAAQMD) regarding the installation of a generator and provide either an authority to construct letter or exemption letter prior to building permit issuance.

Environmental Health Services

9. At building permit phase, and prior to final sign-off, the applicant shall contact Dirk Jensen, djensen@smcgov.org, for assistance to submit a Hazardous Materials Business Plan to the California Environmental Reporting System once the generator is installed.

Coastside Fire Protection District

- 10. CFC 2022 Section 503.2.3 Fire apparatus access roads shall be designed and maintained to support the imposed loads of fire apparatus and shall be surfaced so as to provide all-weather driving capabilities.
- 11. Coastside Fire Protection District Standard R-001 Emergency access roads shall be designed and maintained to support the imposed load of a fire apparatus weighing at least 75,000 lbs. and shall have a surface providing all weather driving capabilities. Certification by a civil engineer may be required. Grades of less than 15% shall be surfaced with a minimum Class 2 aggregate base or equivalent with 95% compaction.
- 12. CFC 2022 Section 505.1 New and existing buildings shall be provided with approved address identification. The address identification shall be legible and placed in a position that is visible from the street or road fronting the property. Address identification characters shall contrast with their background. Address numbers shall be Arabic numbers or alphabetical letters. Numbers shall not be

spelled out. Each character shall be not less than 4-inches (102 mm)-high with a minimum stroke width of 1/2 inch (12.7 mm). Where required by the fire code official, address identification shall be provided in additional approved locations to facilitate emergency response. Where access is by means of a private road and the building cannot be viewed from the public way, a monument, pole or other sign or means shall be used to identify the structure. Address identification shall be maintained.

- 13. CFC 2022 Section 506.1.3 [Added] When required by the Coastside Fire Protection District, a Knox Box of the size and type designated shall be mounted on the building near the main entrance and shall be located a minimum of 60 inches and not higher than 72 inches above the finished floor, in a location approved by the fire code official. Additional Knox Boxes may be required at rear entrances to buildings. Knox padlocks or Knox Gate Switches may be required at any access as specified by the fire code official.
- 14. Coastside Fire Protection District Standard R-001 & Standard CFS-004 Gates shall be a minimum of 2 feet wider than the roadway they serve. Overhead gate structures shall have a minimum of 15.5 feet of vertical clearance.
- 15. Coastside Fire Protection District Standard R-001 & Standard CFS-004 Locked gates shall be provided with a Knox Box or Knox Padlock for fire department access. Electric gates shall be provided with a Knox Gate Switch and automatically open during power failures, unless equipped with manual override capability that is approved by Coastside Fire Protection District. Gates providing Fire access to a driveway or other roadway shall be located at least 35 feet from the primary road or street and shall open to allow a vehicle to stop without obstructing traffic on the adjoining roadway.
- 16. CFC 2022 Section 304.1.2 Weeds, grass, vines or other growth that is capable of being ignited and endangering property, shall be cut down and removed by the owner or occupant of the premises. Vegetation clearance requirements in wildland-urban interface areas shall be in accordance with Chapter 49.
- 17. CFC 2022 Section 4907.1 Hazardous vegetation and fuels shall be managed to reduce the severity of potential exterior wildfire exposure to buildings and to reduce the risk of fire spreading to buildings as required by applicable laws and regulations. Defensible space will be managed around all buildings and structures in State Responsibility Areas (SRA) as required in Public Resources Code 4291.
- 18. NFPA 37 Section 4.1.1 Engines shall be situated so that they are readily accessible for maintenance, repair, and firefighting.
- 19. NFPA 37 Section 4.1.2.2.1 Dedicated detached structures shall be of noncombustible or fire-resistive construction.

- 20. NFPA 37 Section 4.1.4.1 Engines and, if provided, their weatherproof housings that are installed outdoors shall be located at least 1.5m (5ft.) from openings in walls and at least 1.5m (5ft.) from structures having combustible walls except as provided in 4.1.4.1.1 or 4.1.4.1.2.
- 21. CFC 2022 Section 503.2.7 The grade of the fire apparatus access road shall be within the limits established by the fire code official based on the fire department's apparatus. Grading must comply with San Mateo County Fire Standard Detail CFS-004.
- 22. NFPA 37 Section 6.3.1 Engine-mounted tanks shall be securely mounted on the engine assembly and protected against all of the following:
 - a. Vibration
 - b. Physical damage
 - c. Engine heat
 - d. Exhaust piping heat
- 23. NFPA 37 Section 6.3.3 Fuel tanks located outside, either above ground or underground, or located beneath a structure shall comply with the applicable provisions of NFPA 30.

ATTACHMENT B

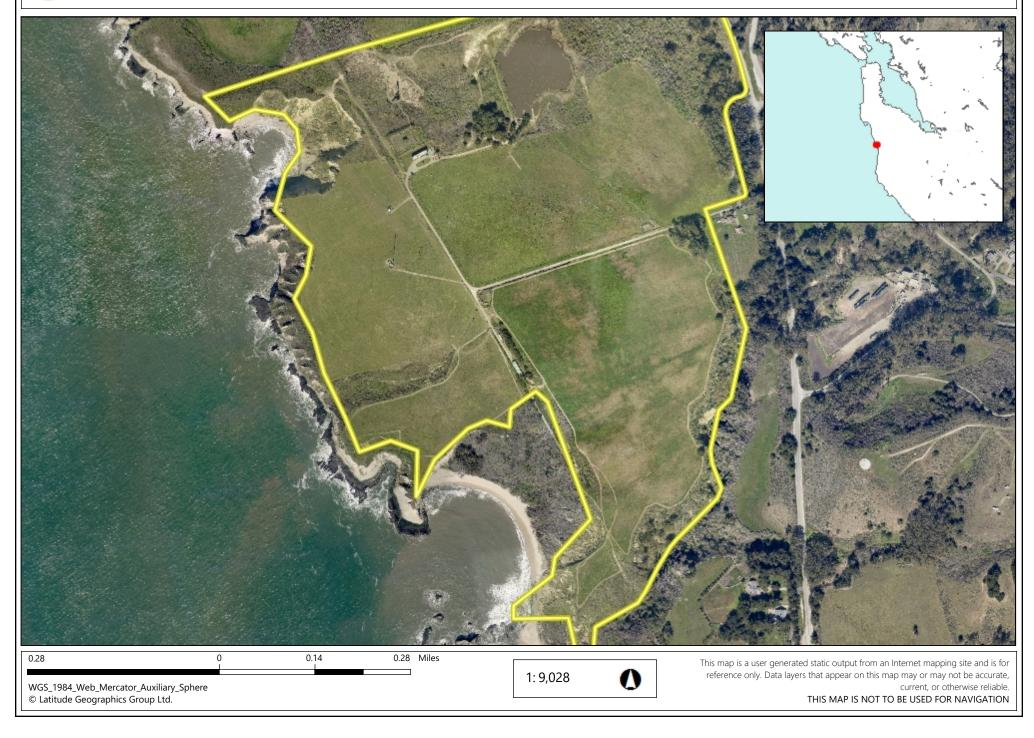


COUNTY OF SAN MATEO - PLANNING AND BUILDING DEPARTMENT



San Mateo County

Attachment B. Location Map



ATTACHMENT C



COUNTY OF SAN MATEO - PLANNING AND BUILDING DEPARTMENT



SITE NUMBER: SITE NAME: SITE TYPE: ADDRESS:



CORPORTION Some Executive Parkwary Suffer 350 SAN RAMON CG 94833 CONTACT: SITH CONNER EMAIL: Geogram Bechellocom PH: (40) 30-3801 Aste ManAGER: PMARSHALL & ASSOCIATTS, LLC (PM&A) CONTACT: SITVEN M. RAMON PM: (30) 99-3801 Aste ManAGER: PMARSHALL & ASSOCIATTS, LLC (PM&A) CONTACT: SITVEN M. RAMON PM: (30) 99-3917 EMAIL: 60-54776 oft.com PH: (90) 997-9917 LEASING MANAGER: PARACON, INC. CONTACT: SITVEN M. RAMON PM: (30) 49-5309 EMAIL: 60-54776 oft.com PH: (90) 997-9917 EMAIL: 81-6557 oft.com PH: (90) 997-9917 EMAIL: 60-54776 oft.com EMAIL: 60-54776 oft.	PROJECT T	EAM	VICINITY MA		
CONSURCTION MARAGER: PROJECT MARAGER: BECHTEL INFRASTRUCTURE & POWER COMPORTING PARAMETS DO Store Descurve PARAMETS DO Store Parameters of the communications of the comment of the communication of the communications of the comment of the communication of the commun	NEW CINGULAR WIRELESS PCS, LLC 5005 EXECUTIVE PARKWAY	DATE CREATED: 10/17/2023	San Mateo 92 Bair Island San Carlos		
PROPERTY OWNER: POWER AGENCY: SEAHAWK RANCH CORP TBD ATTN: KEN JONES PH: TBD 22495 CABRILLO HWY S TELEPHONE AGENCY: HALF MOON, CA 94109 AT&T PHONE: (650) 619-7710 (M) AT&T JURISDICTION: SAN MATEO COUNTY A.P.N.: 066-310-220 CURRENT ZONING: PAD/CD: PLANNED AGRICULTURE DISTRICT/COASTAL DEVELOPMENT DISTRICT DISTRICT/COASTAL DEVELOPMENT DISTRICT EXISTING USE: MULTIUSE, COMMUNICATIONS FACILITY LATITUDE (NAD 83): 37.3824100° 122° 24' 49, 6584" W STATEMENTS: FACILITY IS UNMANNED AND NOT FOR HUMAN HABITATION. ACCESSIBILITY IS NOT REQUIRED PER CFC2022, SECTION 1207 (LIMITED ACCESSIBILITY IS NOT REQUIRED PER CFC2022, SECTION 1207 (LIMITED ACCESSIBILITY IS NOT REQUIRED PER CFC2022, SECTION 1207 (LIMITED ACCESSIBILITY IS NOT REQUIRED PER CFC2022, STRUCTURAL ANALYSIS IS NOT WITHIN THE SCOPE OF FOR ANALYSIS OF EXISTING AND/OR PROPOSED COMPROPOSED COMPROVIDED UNDER SEPARATE COVER. ANTENNA MOUNT ANALYSIS IS NOT WITHIN THE SCOPE OF FOR ANALYSIS OF MOUNT TO SUPPORT EXISTING ANTENNA MOUNT ANALYSIS IS NOT WITHIN THE SCOPE OF FOR ANALYSIS OF MOUNT TO SUPPORT EXISTING	BECHTEL INFRASTRUCTURE & POWER CORPORATION 5000 EXECUTIVE PARKWAY SUITE 350 SAN RAMON CA 94583 CONTACT: KEITH CONNER EMAIL: gkconner@bechtel.com PH: (480) 306-3801 <u>A&E MANAGER</u> : P.MARSHALL & ASSOCIATES, LLC (PM&A) CONTACT: STEVEN M. RAMON EMAIL: <u>SRAMON@CLINELLC.COM</u> <u>LEASING MANAGER</u> : PARACON, INC. CONTACT: RICHARD TANG PHONE: (510) 459-6309	CENTERLINE COMMUNICATIONS CONTACT: ALLYSON POE EMAIL: <u>APOE@CLINELLC.COM</u> <u>RF ENGINEER:</u> CONTACT: EDWIN AVILES EMAIL: ea5477@att.com PH: (909) 997-9917	Haif Mon Bay Woodside St Portola Valley San Gregorio Loma Mar Pescadero		
THOLENTING TOWER ADDITE: SEAHAWK RANCH CORP TBD ATTN: KEN JONES PH: TBD ATTN: KEN JONES PH: TBD 22495 CABRILLO HWY S TELEPHONE AGENCY: HALF MOON, CA 94109 AT&T PHONE: (650) 619-7710 (M) AT&T JURISDICTION: SAN MATEO COUNTY A.P.N.: 066-310-220 CURRENT ZONING: PAD/CD: PLANNED AGRICULTURE DISTRICT/COASTAL DEVELOPMENT DISTRICT EXISTING USE: FXISTING USE: MULTIUSE PROPOSED USE: MULTIUSE, COMMUNICATIONS FACILITY TRASH DISPOSAL IS REQUIRED FOR ROUTINE MAINTENANCE. THE PRO DISTRICT/C22 24 49.6584" W ACCESSIBILITY REQUIREMENTS: FACILITY IS UNMANNED AND NOT FOR HUMAN HABITATION. ACCESSIBILITY IS NOT REQUIRED PER CFC2022, SECTION 1207 (LIMITED ACCESS SPACE) OCCUPANCY GROUPS: U TYPE OF CONSTRUCTION: II-B	SITE INFORM	ATION	GENERAL CONTRAC		
A.P.N.: 066-310-220 CURRENT ZONING: PAD/CD: PLANNED AGRICULTURE DISTRICT/COASTAL DEVELOPMENT DISTRICT EXISTING USE: MULTIUSE, COMMUNICATIONS FACILITY LATITUDE (NAD 83): 37.3824100° 37° 22' 56.676" N LONGITUDE (NAD 83): -122.4137940° 122° 24' 49.6584" W ACCESSIBILITY REQUIREMENTS: FACILITY IS UNMANNED AND NOT FOR HUMAN HABITATION. ACCESSIBILITY IS UNMANNED AND NOT FOR HUMAN HABITATION. ACCESSIBILITY IS UNMANNED AND NOT FOR HUMAN HABITATION. ACCESS SPACE) OCCUPANCY GROUPS: U TYPE OF CONSTRUCTION: II-B STRUCTURAL ANALYSIS IS NOT WITHIN THE SCOPE OF FOR ANALYSIS OF EXISTING AND/OR PROPOSED CON PROVIDED UNDER SEPARATE COVER. ANTENNA MOUNT ANALYSIS IS NOT WITHIN THE SCOPE OF FOR ANALYSIS OF MOUNT TO SUPPORT EXISTING	SEAHAWK RANCH CORP ATTN: KEN JONES 22495 CABRILLO HWY S HALF MOON, CA 94109 EMAIL: KEJ@SEAHAWKCAPITAL.COM	TBD PH: TBD TELEPHONE AGENCY:	DO NOT SCALE DRAWINGS THESE PLANS ARE FORMATTED TO BE FULL SIZE AT 24" X 3 PLANS AND EXISTING DIMENSIONS AND CONDITIONS OI IMMEDIATELY NOTIFY THE ARCHITECT/ENGINEER IN WRIT PROCEEDING WITH THE WORK OR MATERIAL ORDERS OI		
DISTRICT/COASTAL DEVELOPMENT DISTRICT EXISTING USE: MULTIUSE PROPOSED USE: MULTIUSE, COMMUNICATIONS FACILITY LATITUDE (NAD 83): 37.3824100° 37° 22' 56.676" N LONGITUDE (NAD 83): -122.4137940° 122° 24' 49.6584" W <u>ACCESSIBILITY REQUIREMENTS</u> : FACILITY IS UNMANNED AND NOT FOR HUMAN HABITATION. ACCESSIBILITY IS UNMANNED AND NOT FOR HUMAN HABITATION. ACCESSIBILITY IS UNMANNED PER CFC2022, SECTION 1207 (LIMITED ACCESS SPACE) OCCUPANCY GROUPS: U TYPE OF CONSTRUCTION: II-B STRUCTURAL ANALYSIS IS NOT WITHIN THE SCOPE OF FOR ANALYSIS OF EXISTING AND/OR PROPOSED COM PROVIDED UNDER SEPARATE COVER. ANTENNA MOUNT ANALYSIS IS NOT WITHIN THE SCOPE OF SET. FOR ANALYSIS OF MOUNT TO SUPPORT EXISTING		JNTY	GENERAL NO		
122° 24' 49.6584" W STATEME ACCESSIBILITY REQUIREMENTS: FACILITY IS UNMANNED AND NOT FOR HUMAN HABITATION. ACCESSIBILITY IS NOT REQUIRED PER CFC2022, SECTION 1207 (LIMITED ACCESS SPACE) OCCUPANCY GROUPS: U TYPE OF CONSTRUCTION: II-B ANTENNA MOUNT ANALYSIS IS NOT WITHIN THE SCOPE OF FOR ANALYSIS OF EXISTING AND/OR PROPOSED CON PROVIDED UNDER SEPARATE COVER. ANTENNA MOUNT ANALYSIS IS NOT WITHIN THE SCOPE SET. FOR ANALYSIS OF MOUNT TO SUPPORT EXISTING	EXISTING USE: PROPOSED USE: LATITUDE (NAD 83): DISTRICT/COASTA MULTIUSE MULTIUSE, COMM 37.3824100° 37° 22' 56.676'' N	AL DEVELOPMENT DISTRICT	THE FACILITY IS UNMANNED AND NOT FOR HUMAN HAB AS REQUIRED FOR ROUTINE MAINTENANCE. THE PROJEC DISTURBANCE OR EFFECT ON DRAINAGE; NO SANITARY TRASH DISPOSAL IS REQUIRED AND NO COMMERCIAL SI		
HUMAN HABITATION. ACCESSIBILITY IS NOT REQUIRED PER CFC2022, SECTION 1207 (LIMITED ACCESS SPACE) OCCUPANCY GROUPS: U TYPE OF CONSTRUCTION: II-B STRUCTURAL ANALYSIS IS NOT WITHIN THE SCOPE OF PROVIDED UNDER SEPARATE COVER. ANTENNA MOUNT ANALYSIS IS NOT WITHIN THE SCOPE SET. FOR ANALYSIS OF MOUNT TO SUPPORT EXISTING			STATEMEN		
	HUMAN HABITATION. ACCESSIBILITY IS NO SECTION 1207 (LIMITED ACCESS SPACE) OCCUPANCY GROUPS: U		STRUCTURAL ANALYSIS IS NOT WITHIN THE SCOPE OF WO FOR ANALYSIS OF EXISTING AND/OR PROPOSED COMPO PROVIDED UNDER SEPARATE COVER. ANTENNA MOUNT ANALYSIS IS NOT WITHIN THE SCOPE O SET. FOR ANALYSIS OF MOUNT TO SUPPORT EXISTING AN TO ANTENNA MOUNT STRUCTURAL ANALYSIS PROVIDED		

FA#: 15974410 LTE1C CELL SITE REPLACEME AT&T PACE#: MRSFR097724 PTN#: 3701A16VYQ 5G NR 1DR-2 PACE#: MRSFR103438 3701A18YQQ PTN#: 5G NR 1DR-2 CCL05855 PACE#: MRSFR103442 PTN#: 3701A18YQC SEAHAWK RANCH LTE 4C PACE#: MRSFR103390 GUY TOWER / CWIC PTN#: 3701A18YR8 LTE 2C PACE#: MRSFR103467 1 MEYN ROAD PTN#: 3701A18YNV LTE 3C HALF MOON BAY, CA 94019 PACE#: MRSFR103430 3701A18YQ0 PTN#: CODE COMPLIANCE AP ALL WORK AND MATERIALS SHALL BE PERFORMED AND INSTALLED IN ACCORDANCE WITH THE CURREN EDITIONS OF THE FOLLOWING CODES AS ADOPTED BY THE LOCAL GOVERNING AUTHORITIES. NOTHING Fremont IN THESE PLANS IS TO BE CONSTRUED TO PERMIT WORK NOT CONFORMING TO THESE CODES. Newark CALIFORNIA BUILDING STANDARDS CODE: 2022 TRIENNIAL EDITION OF TITLE 24, WITH AN EFFECTIV DATE OF JANUARY 1, 2023. PART 1 - CALIFORNIA ADMINISTRATIVE CODE PART 2 - CALIFORNIA BUILDING CODE, BASED ON THE 2021 INTERNATIONAL BUILDING CODE PART 2.5 - CALIFORNIA RESIDENTIAL CODE, BASED ON THE 2021 INTERNATIONAL RESIDENTIAL CODI East Palo Alto PART 3 - CALIFORNIA ELECTRICAL CODE, BASED ON THE 2020 NATIONAL ELECTRICAL CODE PART 4 - CALIFORNIA MECHANICAL CODE, BASED ON THE 2021 UNIFORM MECHANICAL CODE Palo Alto PART 5 - CALIFORNIA PLUMBING CODE, BASED ON THE 2021 UNIFORM PLUMBING CODE PART 6 - CALIFORNIA ENERGY CODE PART 7 - VACANT PART 8 - CALIFORNIA HISTORICAL BUILDING CODE PART 9 - CALIFORNIA FIRE CODE, BASED ON THE 2021 INTERNATIONAL FIRE CODE Mountai PART 10 - CALIFORNIA EXISTING BUILDING CODE, BASED ON THE 2021 INTERNATIONAL EXISTING View Sunnyvale BUILDING CODE PART 11 - CALIFORNIA GREEN BUILDING STANDARDS CODE (CGBSC; ALSO KNOWN AS CALGREEN Santa Clara PART 12 - CALIFORNIA REFERENCED STANDARDS CODE 280 ANSI/TIA-222 (REV H) 3. 2021 NFPA 101, LIFE SAFETY CODE Cupertino 4. 2022 NFPA 72, NATIONAL FIRE ALARM AND SIGNALING CODE Fruit 5. 2022 NFPA 13, STANDARD FOR THE INSTALLATION OF SPRINKLER SYSTEMS (85) Campbel Saratoga Los Gatos CTOR NOTES **DRIVING DIRECTIONS** 36". CONTRACTORS SHALL VERIFY ALL FROM: AT&T CORPORATE OFFICES ON THE JOB SITE AND SHALL 5001 EXECUTIVE PKWY RITING OF ANY DISCREPANCIES BEFORE SAN RAMON, CA 94583 OR BE RESPONSIBLE FOR THE SAME. TO: 1 MEYN ROAD HALF MOON BAY, CA 94019 **IOTES** ABITATION. A TECHNICIAN WILL VISIT THE SITE ECT WILL NOT RESULT IN ANY SIGNIFICANT Y SEWER SERVICE, POTABLE WATER, OR SIGNAGE IS PROPOSED. NTS VORK CONTAINED IN THIS DRAWINGS SET. PONENTS, REFER TO STRUCTURAL ANALYSIS OF WORK CONTAINED IN THIS DRAWING AND/OR PROPOSED COMPONENTS, REFER D UNDER SEPARATE COVER.

329590

USID#:

	SHEET INDEX REV.	Б	
NT	T-1 TITLE SHEET C GN-1 GENERALNOTES C GN-2 CFC 2022 SECTION 1207 COMPLIANCE C C-1 TITLE REVIEW 1 C-2 TITLE REVIEW 1 C-3 TITLE REVIEW 1 A-1 OVERALL SITE PLAN C A-1.1 ENLARGED SITE PLANS C A-2 EQUIPMENT PLANS C A-3 ANTENNA PLANS C A-3.1 RF SCHEDULES C A-5 NORTHWEST ELEVATIONS C A-6 SOUTHWEST ELEVATIONS C E-1 ELECTRICAL NOTES C E-2 ELECTRICAL SITE PLAN C E-3 ELECTRICAL PANEL SCHEDULE AND SINGLE LINE DIAGRAM_C	VENDOR: APPLICANT:	SOOS EXECUTIVE PARKWAY SAN RAMON, CA 94583
T		SITE INFORMATION:	CCL05855 SEAHAWK RANCH
E		ECORD:	FA#: 15974410 PACE#: MRSFR097724 PT#: 3701A16VYQ IED FOK 62%ZD.2 SWK SWK SWK SWK SVD2%SCD.2 IED FOK 62%ZD.2 SWK IED FOK 62%ZD.2 SWK IED FOK 62%ZD.2 SWK IED FOK 62%ZD.2 SWK
	PROJECT DESCRIPTION INSTALLATION OF A NEW SITE BUILD, UNMANNED TELECOMMUNICATIONS FACILITY, CONSISTING OF THE FOLLOWING: ANTENNA SOW: • REMOVE EXISTING ANTENNAS FROM (E) 197'-4" HIGH GUY TOWER • INSTALL NEW ANTENNAS ON (E) 148'-8" HIGH GUY TOWER • INSTALL (2) AT&T ANTENNA MOUNTS • INSTALL (12) AT&T PANEL ANTENNAS • INSTALL (9) AT&T REMOTE RADIO UNITS (RRU'S)	DESIGN RE	REV DATE DES A 11/06/23 ISSUED B 12/06/24 ISSUED C 01/31/24 ISSUED I 01/31/24 ISSUED
	 INSTALL (7) AT&T REMOTE RADIO UNITS (RRUS) INSTALL (6) AT&T PIPE TO PIPE MOUNT INSTALL (6) AT&T DC-9 SURGE SUPPRESSORS INSTALL (7) POWER & (3) FIBER TRUNKS TO PROPOSED DC9 WITHIN (6) 4'Ø U.G. CONDUIT EQUIPMENT SOW: REMOVE (1) EXISTING RBA72 CABINET REMOVE (2) EXISTING RBA72 CABINETS REMOVE (1) EXISTING GPS ANTENNA REMOVE (1) EXISTING DC-6 SURGE SUPPRESSOR INSTALL (1) AT&T 30KW BACK-UP DIESEL GENERATOR MOUNTED ON EXISTING CONCRETE PAD INSTALL (1) AT&T CWIC (SATN-71) EQUIPMENT SHELTER MOUNTED ON PROPOSED 8'x8' CONCRETE PAD INSTALL (1) AT&T 4'x4' CONCRETE STOOP (1) VERTIV 7100 DCPP RACK (9) -58V CONVERTER MODULE WITHIN DCPP (12) -48VRECTIFIERS WITHIN DCPP (12) 58V CONVERTERS (8) 190AH BATTERIES (2) EQUIPMENT RACKS (2) 6651 WITHIN RACK 	SHEET TITLE: PROFESSIONAL STAMP:	It is a violation of law for any persons, unless they are acting under the direction of a licensed professional engineer, to alter this document
	 (1) SIAD WITHIN RACK (1) 200A INTEGRATED LOAD CENTER PANEL INSTALL (1) AT&T DC50 CABINET MOUNTED SHELTER INSTALL (1) AT&T GPS ANTENNA MOUNTED ON C-WIC SHELTER INSTALL (1) AT&T 4"Ø FIBER CONDUIT APPROX: 45'-0" INSTALL (1) AT&T 2"Ø POWER CONDUIT APPROX: 45'-0" INSTALL (6) AT&T 4"Ø CONDUIT AND STUB UPS 	SHEET NAME:	TITLE SHEET

GENERAL CONSTRUCTION NOTES:

- 1. PLANS ARE INTENDED TO BE DIAGRAMMATIC OUTLINE ONLY, UNLESS NOTED OTHERWISE. THE WORK SHALL INCLUDE FURNISH APPURTENANCES AND LABOR NECESSARY TO COMPLETE ALL INSTALLATIONS AS INDICATED ON THE DRAWINGS.
- 2. THE CONTRACTOR SHALL OBTAIN, IN WRITING, AUTHORIZATION TO PROCEED BEFORE STARTING WORK ON ANY ITEM NOT C THE CONTRACT DOCUMENTS.
- 3. CONTRACTOR SHALL CONTACT USA (UNDERGROUND SERVICE ALERT) AT (800) 227-2600, FOR UTILITY LOCATIONS, 48 HOUR EXCAVATION, SITE WORK OR CONSTRUCTION.
- 4. THE CONTRACTOR SHALL INSTALL ALL EQUIPMENT AND MATERIALS IN ACCORDANCE WITH MANUFACTURER'S RECOMMENT INDICATED OTHERWISE, OR WHERE LOCAL CODES OR REGULATIONS TAKE PRECEDENCE.
- 5. ALL CONSTRUCTION SHALL BE IN ACCORDANCE WITH THE CBC / UBC'S REQUIREMENTS REGARDING EARTHQUAKE RESISTAN PIPING, LIGHT FIXTURES, CEILING GRID, INTERIOR PARTITIONS, AND MECHANICAL EQUIPMENT. ALL WORK MUST COMPLY WI AND REGULATIONS.
- REPRESENTATIONS OF TRUE NORTH, OTHER THAN THOSE FOUND ON THE PLOT OF SURVEY DRAWINGS, SHALL NOT BE USED TO OF TRUE NORTH AT THE SITE. THE CONTRACTOR SHALL RELY SOLELY ON THE PLOT OF SURVEY DRAWING AND ANY SURVEYOR ESTABLISHMENT OF TRUE NORTH, AND SHALL NOTIFY THE ARCHITECT / ENGINEER PRIOR TO PROCEEDING WITH THE WORK IF BETWEEN THE VARIOUS ELEMENTS OF THE WORKING DRAWINGS AND THE TRUE NORTH ORIENTATION AS DEPICTED ON THE C SHALL ASSUME SOLE LIABILITY FOR ANY FAILURE TO NOTIFY THE ARCHITECT / ENGINEER.
- 7. THE BUILDING DEPARTMENT ISSUING THE PERMITS SHALL BE NOTIFIED AT LEAST TWO WORKING DAYS PRIOR TO THE COMMEN OTHERWISE STIPULATED BY THE CODE ENFORCEMENT OFFICIAL HAVING JURISDICTION.
- 8. DO NOT EXCAVATE OR DISTURB BEYOND THE PROPERTY LINES OR LEASE LINES, UNLESS OTHERWISE NOTED.
- 9. ALL EXISTING UTILITIES, FACILITIES, CONDITIONS, AND THEIR DIMENSIONS SHOWN ON THE PLAN HAVE BEEN PLOTTED FROM A ARCHITECT / ENGINEER AND THE OWNER ASSUME NO RESPONSIBILITY WHATSOEVER AS TO THE SUFFICIENCY OR THE ACCUR SHOWN ON THE PLANS, OR THE MANNER OF THEIR REMOVAL OR ADJUSTMENT. CONTRACTORS SHALL BE RESPONSIBLE FOR OF ALL EXISTING UTILITIES AND FACILITIES PRIOR TO START OF CONSTRUCTION. CONTRACTORS SHALL ALSO OBTAIN FROM E INFORMATION RELATIVE TO WORKING SCHEDULES AND METHODS OF REMOVING OR ADJUSTING EXISTING UTILITIES.
- 10. CONTRACTOR SHALL VERIFY ALL EXISTING UTILITIES, BOTH HORIZONTAL AND VERTICALLY, PRIOR TO THE START OF CONSTRUCT DOUBTS AS TO THE INTERPRETATION OF PLANS SHOULD BE IMMEDIATELY REPORTED TO THE ARCHITECT / ENGINEER FOR RESC NO FURTHER WORK SHALL BE PERFORMED UNTIL THE DISCREPANCY IS CHECKED AND CORRECTED BY THE ARCHITECT / ENG INSTRUCTION MEANS CONTRACTOR WILL HAVE WORKED AT HIS/HER OWN RISK AND EXPENSE.
- 11. ALL NEW AND EXISTING UTILITY STRUCTURES ON SITE AND IN AREAS TO BE DISTURBED BY CONSTRUCTION SHALL BE ADJUSTED FINAL INSPECTION OF WORK.
- 12. ANY DRAIN AND/OR FIELD TILE ENCOUNTERED / DISTURBED DURING CONSTRUCTION SHALL BE RETURNED TO IT'S ORIGINAL COMPLETION OF WORK. SIZE, LOCATION AND TYPE OF ANY UNDERGROUND UTILITIES OR IMPROVEMENTS SHALL BE ACCUR "AS-BUILT" DRAWINGS BY GENERAL CONTRACTOR, AND ISSUED TO THE ARCHITECT / ENGINEER AT COMPLETION OF PROJECT
- 13. ALL TEMPORARY EXCAVATIONS FOR THE INSTALLATION OF FOUNDATIONS, UTILITIES, ETC., SHALL BE PROPERLY LAID BACK OF CORRECT OCCUPATIONAL SAFETY AND HEALTH ADMINISTRATION (OSHA) REQUIREMENTS.

APPLICABLE CODES, REGULATIONS AND STANDARDS:

- 1. SUBCONTRACTOR'S WORK SHALL COMPLY WITH ALL APPLICABLE NATIONAL, STATE, AND LOCAL CODES AS ADOPTED BY THE LOCAL AUTHORITY HAVING JURISDICTION (AHJ) FOR THE LOCATION.
- 2. THE EDITION OF THE AHJ ADOPTED CODES AND STANDARDS IN EFFECT ON THE DATE OF CONTRACT AWARD SHALL GOVERN THE DESIGN.
- 3. SUBCONTRACTOR'S WORK SHALL COMPLY WITH THE LATEST EDITION OF THE FOLLOWING STANDARDS:
- 3.1. AMERICAN CONCRETE INSTITUTE (ACI) 318, BUILDING CODE REQUIREMENTS FOR STRUCTURAL CONCRETE
- 3.2. AMERICAN INSTITUTE OF STEEL CONSTRUCTION (AISC), MANUAL OF STEEL CONSTRUCTION, ASD, 15TH EDITION
- TELECOMMUNICATIONS INDUSTRY ASSOCIATION (TIA) 222-H, STRUCTURAL STANDARD FOR STRUCTURAL ANTENNA TOWER AND ANTENNA SUPPORTING STRUCTURES 3.3.
- 3.4. INSTITUTE FOR ELECTRICAL AND ELECTRONICS ENGINEERS (IEEE) 81, GUIDE FOR MEASURING EARTH RESISTIVITY, GROUND IMPEDANCE, AND EARTH SURFACE POTENTIALS OF A GROUND SYSTEM IEEE 1100 (1999) RECOMMENDED PRACTICE FOR POWERING AND GROUNDING OF ELECTRICAL EQUIPMENT.
- 3.5. IEEE C62.41, RECOMMENDED PRACTICES ON SURGE VOLTAGES IN LOW VOLTAGE AC POWER CIRCUITS (FOR LOCATION CATEGORY "C3" AND "HIGH SYSTEM EXPOSURE")
- TIA 607 COMMERCIAL BUILDING GROUNDING AND BONDING REQUIREMENTS FOR TELECOMMUNICATIONS TELCORDIA GR-63 NETWORK 3.6.
- 3.7. EQUIPMENT-BUILDING SYSTEM (NEBS): PHYSICAL PROTECTION
- 3.8. TELCORDIA GR-347 CENTRAL OFFICE POWER WIRING
- 3.9. TELCORDIA GR-1275 GENERAL INSTALLATION REQUIREMENTS
- 3.10. TELCORDIA GR-1503 COAXIAL CABLE CONNECTIONS
- 3.11. ANY AND ALL OTHER LOCAL & STATE LAWS AND REGULATIONS
- 3.12. FOR ANY CONFLICTS BETWEEN SECTIONS OF LISTED CODES AND STANDARDS REGARDING MATERIAL, METHODS OF CONSTRUCTION, OR OTHER REQUIREMENTS, THE MOST RESTRICTIVE SHALL GOVERN. WHERE THERE IS CONFLICT BETWEEN A GENERAL REQUIREMENT AND A SPECIFIC REQUIREMENT, THE SPECIFIC REQUIREMENT SHALL GOVERN.

SHING MATERIALS, EQUIPMENT,	A.B. ABV.
	ACCA
CLEARLY DEFINED OR IDENTIFIED BY	ADD'L A.F.F.
rs before proceeding with any	A.F.G.
AS DEFORE PROCEEDING WITH ANT	ALUM. ALT.
DATIONS UNLESS SPECIFICALLY	ANT. APPRX.
	ARCH.
NCE, FOR, BUT NOT LIMITED TO,	AWG. BLDG.
ITH LOCAL EARTHQUAKE CODES	BLK.
	BLKG. BM.
O IDENTIFY OR ESTABLISH BEARING	B.N. BTCW.
R'S MARKINGS AT THE SITE FOR THE	B.O.F.
ANY DISCREPANCY IS FOUND	B/U CAB.
CIVIL SURVEY. THE CONTRACTOR	CANT.
	C.I.P. CLG.
NCEMENT OF WORK, OR AS	CLR. COL.
	COL. CONC.
	CONN. CONST
AVAILABLE RECORDS. THE	CONT.
RACY OF THE INFORMATION	d DBL.
R DETERMINING EXACT LOCATION	DEPT.
ACH UTILITY COMPANY DETAILED	D.F. DIA.
	DIAG.
CTION. ANY DISCREPANCIES OR OLUTION AND INSTRUCTION, AND	DIM. DWG.
GINEER. FAILURE TO SECURE SUCH	DWL. EA.
SINLER. TAILORE TO SECORE SUCH	EL.
d to finish elevations prior to	ELEC. ELEV.
	EMT.
CONDITION PRIOR TO	E.N. ENG.
RATELY NOTED AND PLACED ON	EQ.
CT.	EXP. EXST.(E)
OR BRACED IN ACCORDANCE WITH	EXT. FAB.
	F.F.
	F.G.

FIN.

FLR.

ANCHOR BOLT	
ABOVE	
	LE COVER ASSEMBLY
ABOVE FINISHE ALUMINUM	DGRADE
ALTERNATE	
ANTENNA	
APPROXIMATE	(LY)
ARCHITECT(UR	
AMERICAN WI	RE GAUGE
BUILDING	
BLOCK	
BLOCKING BEAM	
BOUNDARY NA	IUNG
BARE TINNED C	-
BOTTOM OF FC	
BACK-UP CABI	
CABINET	
CANTILEVER(ED	,
CEILING	
CLEAR COLUMN	
CONCRETE	
CONNECTION(OR)
CONSTRUCTIO	-
CONTINUOUS	
PENNY (NAILS)	
DOUGLAS FIR DIAMETER	
DIMENSION	
DRAWING(S)	
DOWEL(S)	
EACH	
ELEVATION	
ELECTRICAL	
ELEVATOR ELECTRICAL ME	
EDGE NAIL	TALLIC TUDING
ENGINEER	
EQUAL	
expansion	
EXISTING	
EXTERIOR	
	אכ
FINISH GRADE FINISH(ED)	
FLOOR	
. 20 0	

FDN.	
F.O.C.	
F.O.M.	
F.O.S.	
F.O.W.	
F.S.	
FT.(')	
FTG.	
G.	
GA.	
GI.	
G.F.I.	
INTERRU	
GLB. (G	LU-LAM)
GPS	,
GRND.	
חחח	
HDR.	
HGR.	
HT.	
ICGB.	
IN. (")	
INT.	
LB.(#)	
L.B.	
L.F.	
L.	
MAS.	
MAX.	
M.B.	
MECH.	
MFR.	
MIN.	
MISC.	
MTL.	
(N)	
NO.(#)	
N.T.S.	
O.C.	
OPNG.	
P/C	
PCS	
	-0
Servici	=5
PLY.	
PPC	
PRC	
_	
P.S.F.	
P.S.I.	
P.T.	
PWR.	
QTY.	
RAD.(R)	
REF.	
REINF.	
req'd/	
RGS.	
KGJ.	

FACE OF STUD FACE OF STUD FACE OF WALL FINISH SURFACE FOOT (FEET) FOOTING GROWTH (CABINET) GAUGE GALVANIZE(D) GROUND FAULT CIRC
GLUE LAMINATED BE GLOBAL POSITIONING GROUND HEADER HANGER HEIGHT
ISOLATED COPPER G INCH(ES) INTERIOR POUND(S) LAG BOLTS
LINEAR FEET (FOOT) LONG(ITUDINAL) MASONRY MAXIMUM
MACHINE BOLT MECHANICAL MANUFACTURER MINIMUM MISCELLANEOUS
METAL NEW NUMBER NOT TO SCALE ON CENTER
OPENING PRECAST CONCRETE PERSONAL COMMUN
PLYWOOD POWER PROTECTION PRIMARY RADIO CAE POUNDS PER SQUAR POUNDS PER SQUAR PRESSURE TREATED POWER (CABINET) QUANTITY RADIUS

ABBREVIATIONS:

SYMBOLS LEGEN

_____ _ _ _

OFFICE

<u>1D</u> :		
1	BLDG. SECTION	d
	WALL SECTION	
	DETAIL	
4	ELEVATION	
	DOOR SYMBOL WINDOW SYMBOL TILT-UP PANEL MARK PROPERTY LINE CENTERLINE ELEVATION DATUM GRID/COLUMN LINE	
	KEYNOTE, DIMENSION ITEM KEYNOTE, CONSTRUCTION ITEM WALL TYPE MARK ROOM NAME ROOM NAME	

<u>REVIATIONS</u> FOUNDATI		SCH.	SCHEDULE			.0
FACE OF C	CONCRETE	SHT.	SHEET	ANT:		
FACE OF N FACE OF S		SIM. SPEC.	SIMILAR SPECIFICATIONS	APPLICANT		AT&T
FACE OF V FINISH SURI		SQ. S.S.	SQUARE STAINLESS STEEL	APF	-	
FOOT (FEET		STD.	STANDARD			ECUTIVE PARKWAY AMON, CA 94583
FOOTING GROWTH ((CABINET)	STL. Struc.	STEEL STRUCTURAL			AMON, CA 74363
GAUGE	·	TEMP.	TEMPORARY	E		
GALVANIZ GROUND F	E(D) FAULT CIRCUIT	THK. T.N. T.O.A.	THICK (NESS) TOE NAIL TOP OF ANTENNA			
	INATED BEAM OSITIONING SYSTEM	T.O.C. T.O.F.	TOP OF CURB TOP OF FOUNDATION	ivi		N/04
GROUND		T.O.P.	TOP OF PLATE (PARAPET)	VENDOR		HALL & ASSOCIATES
HEADER HANGER		T.O.S. T.O.W.	TOP OF STEEL TOP OF WALL	VEN		LINE COMMUNICATIONS COMPANY
	Copper ground bus	TYP. U.G.	TYPICAL UNDER GROUND		RC	MB WOODS PKWY. STE 210 DSWELL, GA 30076
INCH(ES)	COFFER GROUND BUS	U.L.	UNDERWRITERS LABORATORY		OF	FICE (678) 280-2325
INTERIOR POUND(S)		U.N.O. V.I.F.	UNLESS NOTED OTHERWISE VERIFY IN FIELD			
LAG BOLTS		W	WIDE (WIDTH)			
LINEAR FEE LONG(ITUE	. ,	w/ WD.	WITH WOOD			
MASONRY		W.P.	WEATHERPROOF			LO5855
MAXIMUM MACHINE		₩T. ©	WEIGHT CENTERLINE			
MECHANIC MANUFAC		Р	PLATE, PROPERTY LINE	···	SEAH	HAWK RANCH
MINIMUM				TION		
MISCELLAN METAL	NEOUS			MA		
NEW				INFORMATION		
NUMBER NOT TO SC	CALE			SITE IN	HALF N	100N BAY, CA 94019
ON CENTE OPENING	R			SI		/ 10 / /
PRECAST C	CONCRETE					
PERSONAL	COMMUNICATION					15074410
PLYWOOD					FA#: PACE#:	15974410 MRSFR097724
	OTECTION CABINET				PT#:	3701A16VYQ
POUNDS P	er square foot			– F	· ~	<u>م</u>
POUNDS P PRESSURE 1	er square inch ireated				INT. BH SMR	SMR
POWER (C QUANTITY	ABINET)					
RADIUS					s s	s l
	e Ement(ING)				S'DZ%29	95%ZD'S
REQUIRED				ORD:	RIPTION DR 90%Z DR 95%Z	FOR 99
RIGID GAL	VANIZED STEEL			ECO	DESCRIP ISSUED FOR ISSUED FOR	
				Z Z	I ISSU	ISSUED
				DESIGN RECC		
	d	GROUT OR PLASTER			DATE 11/06/23 12/06/24	01/31/24
		(E) BRICK			D/ 11/0	01/3
					B A EV	0
		(E) MASONRY			REV B	
				h		
		EARTH				
		GRAVEL		·.		
		PLYWOOD		STAMP:		
		SAND		IS T		
		PLYWOOD		ANO		
		SAND		ESSIC		
		(E) STEEL		PROFESSIONAL		lation of law for any
	-•	MATCH LINE		Ē		unless they are acting the direction of a
	· · _	GROUND CONDUCTOR			licensed p	professional engineer,
	—— ОН ——	OVERHEAD SERVICE CO	ONDUCTORS		to alt	er this document
	Tel	TELEPHONE CONDUIT		h		
	Pwr	POWER CONDUIT		TITLE:		
	Coax	COAXIAL CABLE		ET 1		GN-1
		CHAIN LINK FENCE		SHEET		
		WOOD FENCE				
N ITEM	ŧot	(P) ANTENNA				
		(P) RRU				
CTION ITEM		(P) DC SURGE SUPPRESS	SION	AE:		
		(F) ANTENNA		SHEET NAME	GEN	ERAL NOTES
		(F) RRU		SHEE		
		(E) EQUIPMENT				
					L	

COMPLIANCE WITH CFC 2022 SECTION 1207 - OUTDOOR BATTERY SYSTEMS

1207.4 GENERAL INSTALLATIONS REQUIREMENTS

1207.4.1 ELECTRICAL DISCONNECTS:

IN ACCORDANCE WITH SECTION 1207.4.1, THE ESS IS UNDER THE EXCLUSIVE CONTROL OF A COMMUNICATIONS FACILITY AND WILL HAVE ELECTRICAL DISCONNECT SIGNAGE IN ACCORDANCE WITH NFPA 76. SEE EMERGENCY SHUT DOWN AND BACK UP BATTERY DISCONNECT SIGNAGE ON SITE SIGNAGE SHEET IN THIS DRAWING SET.

1207.4.2 WORKING CLEARANCES:

IN ACCORDANCE WITH SECTION 1207.4.2, THE ESS WILL MAINTAIN PROPER WORKING CLEARANCES AS PRESCRIBED BY THE CALIFORNIA ELECTRICAL CODE AND THE MANUFACTURER'S INSTRUCTIONS.

1207.4.4 SEISMIC AND STRUCTURAL DESIGN:

IN ACCORDANCE WITH SECTION 1207.4.4, THE ESS WILL NOT EXCEED THE FLOOR LOADING LIMITATION OF THE BUILDING, REFERENCE PASSING STRUCTURAL ANALYSIS REPORT UNDER SEPARATE COVER.

1207.4.5 VEHICLE IMPACT PROTECTION:

THE ESS CABINETS ARE LOCATED IN AN UNOCCUPIED AND UNMANNED OUTDOOR TELECOMMUNICATIONS FACILITY AND IS NOT SUBJECT TO IMPACT BY VEHICLES. SHOULD THE ESS BE SUBJECT TO POTENTIAL IMPACT BY VEHICLES, IMPACT PROTECTION SHALL BE IN PLACE IN ACCORDANCE WITH SECTION 312.

1207.4.6 COMBUSTIBLE STORAGE:

IN ACCORDANCE WITH SECTION 1207.4.6, NO COMBUSTIBLE MATERIALS WILL BE STORED WITHIN 3' OF THE BATTERY CABINETS.

1207.4.7 TOXIC AND HIGHLY TOXIC GASES:

THE ESS BATTERY CABINET IS LOCATED OUTDOORS AND IS NATURALLY VENTILATED, NO EXHAUST SYSTEM IS REQUIRED.

1207.4.8 SIGNAGE:

IN ACCORDANCE WITH SECTION 1207.4.8, HAZARD SIGNAGE WILL BE PLACED AT THE BATTERY STORAGE SYSTEM INDICATING "DANGER", "LEAD ACID BATTERIES", "CORROSIVE LIQUIDS", ENERGIZED ELECTRICAL CIRCUITS", "NO SMOKING". SEE SITE SIGNAGE SHEET IN THIS DRAWING SET.

1207.4.9 SECURITY OF INSTALLATIONS:

IN ACCORDANCE WITH SECTION 1207.4.9, THE BATTERY CABINETS AND ENCLOSURES WILL BE LOCKED AND SECURED AGAINST UNAUTHORIZED ENTRY.

1207.4.10 OCCUPIED WORK CENTERS:

THE TELECOMMUNICATIONS FACILITY AND IT'S ESS IS UNMANNED AND NOT OCCUPIED BY ANY PERSONNEL OTHER THAN THOSE DIRECTLY INVOLVED IN ITS MAINTENANCE.

1207.4.11 OPEN RACK INSTALLATIONS:

THE TELECOMMUNICATIONS FACILITY/CABINETS ARE LOCKED AND ONLY AUTHORIZED PERSONNEL HAVE ACCESS TO THE FACILITY AND ESS.

1207.4.12 WALK-IN UNITS:

WALK-IN UNITS SHALL BE ENTERED ONLY FOR INSPECTION, MAINTENANCE AND REPAIR OF ESS UNITS AND ANCILLARY EQUIPMENT, AND ARE NOT OCCUPIED FOR ANY OTHER PURPOSES.

1207.8.3 CLEARANCE TO EXPOSURES:

IN ACCORDANCE WITH SECTION 1207.8.3, THE ESS IS IN A WEATHERPROOF ENCLOSURE CONSTRUCTED OF NONCOMBUSTIBLE MATERIALS AND IS AT LEAST 10' FROM ANY LOT LINES, PUBLIC WAYS, BUILDINGS, STORED COMBUSTIBLE MATERIALS, HAZARDOUS MATERIALS, HIGH-PILED STOCK, OR OTHER EXPOSURE hazards.

1207.5.5 FIRE SUPPRESSION SYSTEMS THE ESS IS FOR A LEAD-ACID BATTERY SYSTEMS UNDER THE EXCLUSIVE CONTROL OF A COMMUNICATIONS UTILITY THAT OPERATE AT LESS THAN 50 VAC AND 60 VDC. ADDITIONALLY, THE ESS IS LOCATED OUTDOORS AND DOES NOT REQUIRE AN AUTOMATIC FIRE SUPPRESSION SYSTEM.

1207.5.5.1WATER-REACTIVE SYSTEMS: THE ESS IS A VALVE REGULATED LEAD ACID (VRLA) BATTERY SYSTEM THAT DOES NOT UTILIZE WATER-REACTIVE MATERIALS.

1207.5.2 MAXIMUM ALLOWABLE QUANTITIES: THE ESS IS A VALVE REGULATED LEAD ACID (VRLA) BATTERY SYSTEM AND PER TABLE 1207.5 THE MAXIMUM ALLOWABLE QUANTITY IS "UNLIMITED".

1207.5.1 SIZE AND SEPARATION: PER EXCEPTION 1 IN SECTION 1207.5.1, THE ESS IS A LEAD-ACID BATTERY SYSTEM WHICH IS UNDER THE EXCLUSIVE CONTROL OF A COMMUNICATIONS UTILITY AND IS IN COMPLIANCE WITH NFPA 76.

1207.6.1 EXHAUST VENTILATION: THE CABINETS CONTAINING BATTERIES ARE OUTDOORS AND MEET VENTILATION REQUIREMENTS. THE ESS IS ALSO UNDER THE EXCLUSIVE CONTROL OF A COMMUNICATIONS UTILITY AND IS UNDER THE 1,000 GALLON THRESHOLD NOTED IN SECTION 1207.6.2.3.

1207.6.2.3.

1207.6.2.1 SPILL CONTROL: THE ESS IS STORED IN CABINETS WHICH COME EQUIPPED WITH SPILL CONTROL TRAYS WHICH ARE CAPABLE OF CONTAINING MORE THAN THE SINGLE LARGEST BATTERY OR VESSEL STORED IN THE CABINET. THE ESS IS ALSO UNDER THE EXCLUSIVE CONTROL OF A COMMUNICATIONS UTILITY AND IS UNDER THE 1,000 GALLON THRESHOLD NOTED IN SECTION 1207.6.2.3.

SEE RESPONSE FOR SECTION 1207.6.2 ABOVE, A SPILL CONTAINMENT SYSTEM KIT WILL BE STORED AT THE LEASE AREA. THE ESS IS ALSO UNDER THE EXCLUSIVE CONTROL OF A COMMUNICATIONS UTILITY AND IS UNDER THE 1,000 GALLON THRESHOLD NOTED IN SECTION 1207.6.2.3.

1207.6.4 SAFETY CAPS: IN ACCORDANCE WITH SECTION 1207.6.4, THE PROPOSED BATTERIES SHALL BE EQUIPPED WITH SELF-RESEALING FLAME ARRESTING CAPS.

1207.6.5 THERMAL RUNAWAY: IN ACCORDANCE WITH SECTION 1207.6.5, THE CABINETS CONTAINING BATTERIES SHALL CONTAIN THERMAL RUNAWAY MANAGEMENT.

1207.5.7 VEGETATION CONTROL: IN ACCORDANCE WITH SECTION 1207.5.7, THE OUTDOOR ESS SHALL BE CLEARED OF COMBUSTIBLE VEGETATION AREAS WITHIN 10' ON EACH SIDE OF THE OUTDOOR ESS CABINETS. EXCEPTION FOR SINGLE SPECIMENS OF TREES, SHRUBBERY OR CULTIVATED GROUND COVER SUCH AS GREEN GRASS, IVY, SUCCULENTS OR SIMILAR PLANTS USED AS GROUND COVER PROVIDED THAT THEY DO NOT FORM A MEANS OF READILY TRANSMITTING FIRE.

1207.5.8 MEANS OF EGRESS SEPARATION:

IN ACCORDANCE WITH SECTION 1207.5.8, THE ESS IS LOCATED A MINIMUM OF 10' AWAY FROM ANY MEANS OF EGRESS AND DOES NOT OBSTRUCT OR IMPEDE SAFE EGRESS UNDER FIRE CONDITIONS.

1207.6.2 SPILL CONTROL AND NEUTRALIZATION:

IN COMPLIANCE WITH SECTION 1207.6.2 OF THE 2022 CALIFORNIA FIRE CODE, A SPILL CONTAINMENT SYSTEM KIT WILL BE STORED AT THE LEASE AREA. THE ESS IS ALSO UNDER THE EXCLUSIVE CONTROL OF A COMMUNICATIONS UTILITY AND IS UNDER THE 1,000 GALLON THRESHOLD NOTED IN SECTION

1207.6.2.2 NEUTRALIZATION:



2 2 2 2 2 2 2 2 2 2 2 2 1 1 1 1 20 15 2 2	2 2 1 1
2 2 2 2 2 2 1 1 1 1 20 15	2 2 2 1 1
2 2 2 2 1 1 1 1 20 15	2 2 1 1
2 2 1 1 1 1 20 15	2 1 1
1 1 1 1 20 15	1
1 1 20 15	1 1 20
	1 20
	20
2 2	
	3
2 2	2
1 1	1
0 lbs. 5 lbs	s. (4x) 10 lbs.
3 5	6
2	7
1 1	1
brush 1	1 broom with collapsible handle
1 qt. be	ottle 16 oz. bottle.
	1 with collapsible handle
inet Kits	
~	and the second s
6	
C CONTRACTOR	A state of the local division of the local d
- Postalina	
_	
ENV	RGUAR
	1 qt. b

Lockable Rolling



- 3 neutralizing & absorbing pads IO absorbent wipes
- 2 hazmat disposal bags
- I disposable respirator
- I emergency response guidebook
- 5 lbs. NeutraSorb (acid absorbent & neutralizer)

Part Number

SCK-5 - Also available for NICd (SCK-5-K) applications

Regulations In Compliance With

- Fire Codes
- Building Codes
- OSHA 1920.178

Specifications

- Height: 14.5"
- Diameter: 11.25"

APPLICANT:	AT&T 5005 EXECUTIVE PARKWAY SAN RAMON, CA 94583				
VENDOR:	P. MARSHALL & ASSOCIATES				
SITE INFORMATION:	CCLO5855 SEAHAWK RANCH I MEYN ROAD HALF MOON BAY, CA 94019				
H	PACE#: MRSFR097724 PT#: 3701A16VYQ				
DESIGN RECORD:	DESCRIPTION ISSUED FOR 90%ZD'S ISSUED FOR 95%ZD'S ISSUED FOR 95%ZD'S				
D	REV DATE A 11/06/23 B 12/06/24 C 01/31/24				
PROFESSIONAL STAMP:	It is a violation of law for any persons, unless they are acting under the direction of a licensed professional engineer, to alter this document				
SHEET TITLE:	GN-2				
SHEET NAME:	CFC 2022 SECTION 1207 COMPLIANCE				

NOTES:

OWNER: SEAHAWK RANCH CORP APN: 066-310-220

THIS DRAWING DOES NOT REPRESENT A BOUNDARY SURVEY OF ANY PARCEL OF LAND, NOR DOES IT IMPLY OR INFER THAT A BOUNDARY SURVEY WAS PERFORMED. THIS IS A SPECIALIZED TOPOGRAPHIC MAP WITH PROPERTY AND EASEMENTS BEING A GRAPHIC DEPICTION BASED ON INFORMATION GATHERED FROM VARIOUS SOURCES OF RECORD AND AVAILABLE MONUMENTATION. PROPERTY LINES AND LINES OF TITLE WERE NEITHER INVESTIGATED NOR SURVEYED AND SHALL BE CONSIDERED APPROXIMATE ONLY. NO PROPERTY MONUMENTS WERE SET.

THE EASEMENTS (IF ANY) THAT APPEAR ON THIS MAP HAVE BEEN PLOTTED BASED SOLELY ON INFORMATION CONTAINED IN THE TITLE REPORT BY: XXXX XXXX XXXXX TILE NO. XXXXXXX, DATED XXXX, XXXX WITHIN SAID TITLE REPORT THERE ARE XXXX (XX) EXCEPTIONS LISTED, XXXX (XX) OF WHICH CAN NOT BE PLOTTED.

THE UNDERGROUND UTILITIES (IF ANY) THAT APPEAR ON THIS MAP HAVE BEEN LOCATED BY FIELD OBSERVATION. THE SURVEYOR MAKES NO GUARANTEE THAT THE UNDERGROUND UTILITIES SHOWN COMPRISE ALL SUCH UTILITIES IN THE AREA, EITHER IN SERVICE OR ABANDONED. THE SURVEYOR FURTHER DOES NOT WARRANT THAT THE UNDERGROUND UTILITIES SHOWN ARE IN THE EXACT LOCATION INDICATED ALTHOUGH HE DOES STATE THAT THEY ARE LOCATED AS ACCURATELY AS POSSIBLE FROM THE INFORMATION AVAILABLE.

THE FEDERAL EMERGENCY MANAGEMENT AGENCY FLOOD RATE MAP FOR COMMUNITY NO. 060311, PANEL NO. 0268F, DATED AUGUST 2, 2017 SHOWS THAT THE LOCATION OF THIS SITE FALLS WITHIN ZONE 'X', AREAS OF MINIMAL FLOOD HAZARD

THE LATITUDE AND LONGITUDE AT THE LOCATION AS SHOWN WAS DETERMINED BY GPS OBSERVATIONS.

LAT. 37' 23' 00.29" N. NAD 83 (37.383414') LONG. 122' 24' 46.73" W. NAD 83 (-122.412981') ELEV. 150.9' NAVD 88 (BASIS OF DRAWING)

MEYN RD

SITE

The information shown above meets or exceeds the requirements set forth in FAA order 8260.19D for 1-A accuracy (\pm 20' horizontally and \pm 3' vertically). The horizontal datum (coordinates) are expressed as degrees, minutes and seconds, to the nearest hundredth of a second. The vertical datum (heights) are expressed in feet and decimaLA thereof and are determined to the nearest 0.1 foot.

VICINITY MAP

/3

LEGEND

111

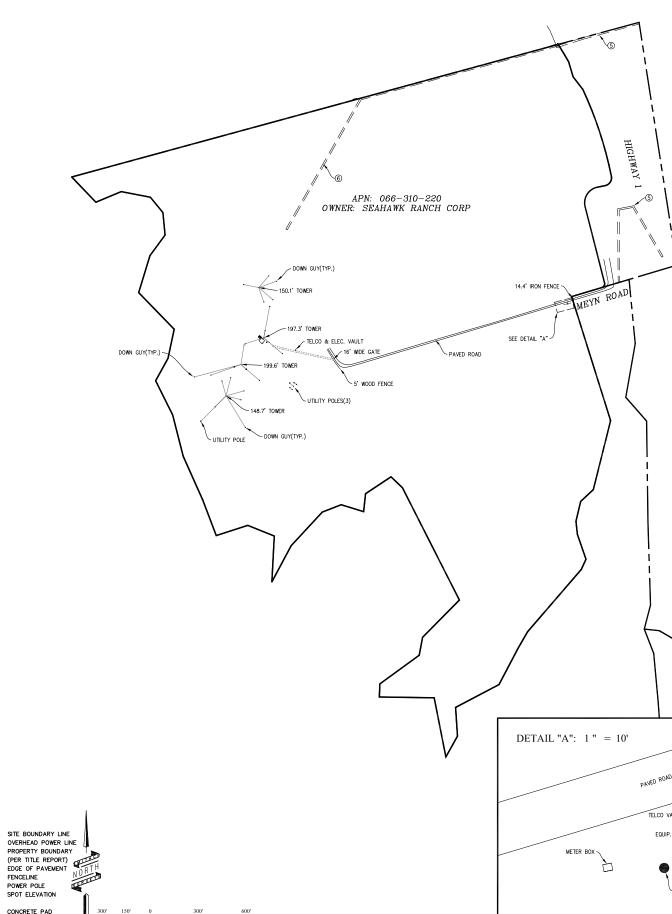
____ · · · ___ · · · ____

•

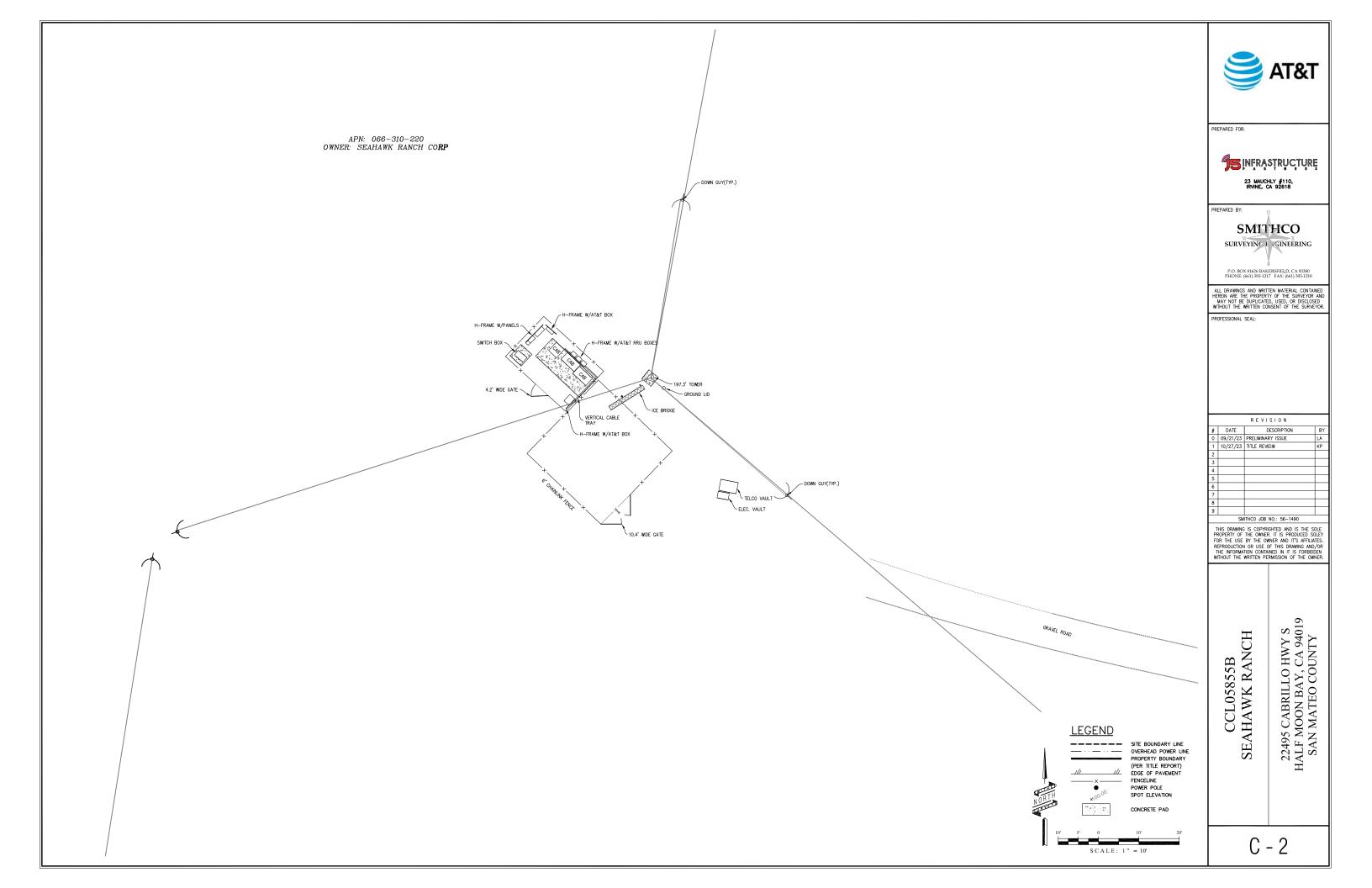
100

111

SCALE: 1'' = 300'



	C -	- 1
NO VAULT SPRINT METER UTUTY POLE #122280226 UTUTY POLE #122280226 UTUTY POLE #122280227 W/TRANS.	CCL05855B SEAHAWK RANCH	22495 CABRILLO HWY S HALF MOON BAY, CA 94019 SAN MATEO COUNTY
	PREPARED FOR: 23 MAUCH INVINE, C PREPARED BY: SURVEYING F PO, BOX SI626 BAK PHONE: (641) 393-121 ALL DRAWINGS AND WRITH HEREIN ARE THE PROPERT MAY NOT BE DUPUCATE WAY	ERSPIELD. CA 93380 7 FAX: (661) 393-1218 FEN MATERAL CONTAINED 0, USED, OR DISCLOSED VO THE SURVEYOR AND 0, USED, OR DISCLOSED VISENT OF THE SURVEYOR. ESCRIPTION BY Y ISSUE LA EW KP LA EW KPA



LESSOR'S PROPERTY LEGAL DESCRIPTION PER TITLE REPORT:

- NAME OF ASSURED: J5 INFRASTRUCTURE PARTNERS LLC
- 2. THE ESTATE OR INTEREST IN THE LAND WHICH IS COVERED BY THIS GUARANTEE IS: FEE AS TO PARCEL(S) ONE AND FIVE: EASEMENT AS TO PARCEL(S) TWO, THREE AND FOUR
- THE LAND REFERRED TO IN THIS GUARANTEE IS DESCRIBED AS FOLLOWS: REAL PROPERTY IN THE UNINCORPORATED AREA OF THE COUNTY OF SAN MATEO, STATE OF CALIFORNIA, DESCRIBED AS FOLLOWS:

PARCEL ONE: BEGINNING AT A POINT ON THE BANK OF THE PACIFIC OCEAN, AT A POST MARKING THE SOUTHWEST CORNER OF THE LANDS CONVEYED BY W. W. MCCOY TO BAILARD AND KENNISON, BY DEED RECORDED IN BOOK 2 OF DEEDS AT PAGE 465 ON APRIL 20, 1861; THENCE ALONG THE SOUTHERLY LINE OF SAID LAST MENTIONED PARCEL OF LAND. NORTH 72' 30' EAST 54.84 CHAINS, MORE OR LESS, TO A POINT IN THE CENTER LINE OF THE COUNTY ROAD LEADING FROM PESCADERO TO SPANISHTOWN, KNOWN AS DIVISION 3, ROUTE 1, SAN MATEO COUNTY HIGHWAY; THENCE SOUTH 9' 15' EAST ALONG THE CENTER OF SAID ROAD, 23.22 CHAINS; THENCE SOUTH 7'1 5'' WEST A DISTANCE OF 10 30 CHAINS, MORE OR LESS TO THE MOST WESTERLY CORNER 72° 57° WEST, A DISTANCE OF 10.32 CHAINS, MORE OF LESS, TO THE MOST WESTERLY CORNER OF THAT CERTAIN TRACT OF LAND CONTAINING 6.41 ACRES, CONVEYED TO HENRY BRUTT, BY DEED RECORDED AUGUST 17, 1903 IN BOOK 107 OF DEEDS AT PAGE 192; THENCE ALONG THE SOUTHWESTERLY LINE OF SAID LAST MENTIONED PARCEL OF LAND, SOUTH 17' 30' EAST 11.30 CHAINS, MORE OR LESS, TO THE CENTER OF LOBITOS CREEK AND THENCE DOWN SAID CREEK TO THE PACIFIC OCEAN AND THENCE NORTHERLY ALONG THE BANK OF THE PACIFIC OCEAN TO THE POINT OF BEGINNING

POINT OF BEGINNING. EXCEPTING THEREFROM SO MUCH AS LIES WITHIN THE FOLLOWING DESCRIBED PARCEL: A STRIP OF LAND 20 FEET WIDE LYING ON EACH SIDE OF THE FOLLOWING DESCRIBED CENTER LINE, GRANTED TO THE COUNTY OF SAN MATEO, BY DEED DATED NOVEMBER 11, 1914 AND RECORDED DECEMBER 30, 1914 IN BOOK 237 OF DEEDS AT PAGE 241, RECORDS OF SAN MATEO COUNTY AND DESCRIBED AS FOLLOWS: BEGINNING IN THE CENTER OF HIGHWAY STATION 289 PLUS 44.25 ROUTE 3, DIVISION 1, SAN

MAILO COUNTY HIGHWAY; THENCE SOUTH 72' 57' WEST 681.12 FEET TO THE WESTERLY LINE OF HENRY BRUTT PROPERTY. ALSO EXCEPTING THERFROM THE LANDS DESCRIBED IN THE DEED FROM MACKAY RADIO AND TELEGRAPH COMPANY, A CALIFORNIA CORPORATION TO THE STATE OF CALIFORNIA, RECORDED APRIL 17, 1942 IN BOOK 1008, PAGE 410, INSTRUMENT NO. 51099-E OFFICIAL RECORDS OF SAN MATEO COUNTY.

ALSO EXCEPTING THEREFROM THE LANDS DESCRIBED IN THE DEED FROM MACKAY RADIO AND TELEGRAPH COMPANY, A DELAWARE CORPORATION TO THE STATE OF CALIFORNIA, RECORDED JUNE 22, 1950 IN BOOK 1882, PAGE 409, INSTRUMENT NO. 66368-I OFFICIAL RECORDS OF SAN MATEO COUNTY. ALSO EXCEPTING THEREFROM THE LANDS DESCRIBED IN THE DEED FROM ITT WORLD

COMMUNICATIONS INC., FORMERLY MACKAY RADIO AND TELEORAPH COMPANY, A DELAWARE CORPORATION TO VERA I. COBURN, RECORDED DECEMBER 30, 1983 UNDER INSTRUMENT NO. 83144026 OFFICIAL RECORDS OF SAN MATEO COUNTY.

PARCEL TWO: THE RIGHT TO LAY DOWN, PERPETUATE AND MAINTAIN A LINE OF PIPE OVER AND ACROSS THAT CERTAIN PARCEL OF LAND GRANTED BY LEYY BROS. TO EDWARD FREY, BY DEED DATED MAY 22, 1903 AND RECORDED JUNE 30, 1903 IN BOOK 96 OF DEEDS AT PAGE 392 AND OVER AND ACROSS THAT CERTAIN PARCEL OF LAND GRANTED BY LEYY BROS. TO HENRY BRUIT, BY DEED DATED MAY 22, 1903 AND RECORDED AUGUST 17, 1903 IN BOOK 107 OF DEEDS AT PAGE 192 AND THEREBY TO CARRY THE WATERS OF SAID LOBITOS CREEK IN A NORTHERLY AND EASTERLY AND WESTERLY DIRECTION TO THOSE LANDS FIRST ABOVE DESCRIBED AND THERE TO ENJOY AND USE THE SAME AND THE SAID LINE OF FIPE TO BE SO LAID AND MAINTAINED AS TO DO AS LITTLE INJURY AS POSSIBLE TO THE SAID LANDS SO GRANTED TO EDWARD FREY AND HENRY BRUTT, WHICH SAID RIGHT OF WAY WAS RESERVED IN SAID TWO LAST ABOVE MENTIONED DEEDS.

PARCEL THREE

PARCEL INKEE: A RIGHT OF WAY FOR THE USE AND MAINTENANCE OF A TWO AND ONE-HALF INCH WATER PIPELINE, AS RESERVED IN THE DEED TO STATE OF CALIFORNIA RECORDED ON JUNE 22, 1950 IN BOOK 1882, PAGE 409 (66368-I) OFFICIAL RECORDS, DESCRIBED AS FOLLOWS: A_STRIP_OF_LAND_10 FEET IN WIDTH LYING 5 FEET ON EACH SIDE OF THE FOLLOWING

DESCRIBED CENTER LINE: COMMENCING AT A POINT ON THE NORTHERLY LINE OF THE COUNTY ROAD (40 FEET WIDE) EXTENDING FROM THE HALF MOON BAY-PESCADERO ROAD TO THE LOBITOS STATION OF THE EXTENDING FROM THE HALF MOON BAY-PESCADERO ROAD TO THE LOBITOS STATION OF THE OCEAN SHORE RAILROAD COMPANY, DISTANT THEREON S. 73' 22' 42" W. 376.72 FEET FROM THE MOST EASTERLY CORNER OF THAT PARCEL OF LAND CONVEYED TO MACKAY RADIO AND TELEGRAPH COMPANY, A CORPORATION OF THE STATE OF DELAWARE, BY DEED RECORDED AUGUST 26, 1946 IN BOOK 1306 AT PAGE 140, OFFICIAL RECORDS OF SAN MATEO COUNTY, SAID POINT OF COMMENCEMENT ALSO BEING DISTANT S. 73' 22' 42" W. 130.90 FEET, FROM ENGINEER'S STATION 101.64.33 ON THE C10 LINE OF THE DEPARTMENT OF PUBLIC WORKS SURVEY FOR THE STATE HIGHWAY IN SAN MATEO COUNTY, BETWEEN HALF MOON BAY AND PESCADERO; ROAD IV-SM-56-C; THENCE FROM SAID POINT OF COMMENCEMENT N. 0' 29' 03" W., 456.15 FEET; THENCE N. 78' 58' 48" E., 95.00 FEET; THENCE S. 30' 08' 20" E., 362.30 FEET.

PARCEL FOUR: A RIGHT OF WAY FOR A BURIED CABLE ALONG A 10 FOOT STRIP OF LAND AS RESERVED IN THE DEED TO THE STATE OF CALIFORNIA, RECORDED JUNE 22, 1950 IN BOOK 1882, PAGE 409 (66368-II) OFFICIAL RECORDS DESCRIBED AS FOLLOWS: COMMENCING AT THE NORTHEASTERLY CORNER OF THAT PARCEL OF LAND CONVEYED TO MACKAY RADIO AND TELEGRAPH COMPANY, A CORPORATION OF THE STATE OF DELAWARE, BY DEED RECORDED AUGUST 26, 1946 IN BOOK 1306 AT PAGE 140, OFFICIAL RECORDS OF SAN MATEO COUNTY, SAID CORNER BEING THE INTERSECTION OF THE NORTHERLY LINE OF SAID PARCEL WITH THE CENTER LINE OF THE HALF MOON BAY-PESCADERO ROAD; THENCE FROM SAID POINT OF COMMENCEMENT ALONG SAID NORTHERLY LINE S. 75' 21' 18' W., 357.65 FEET; THENCE S. 73' 03' 45'' W., 184.13FEET TO A POINT IN A LINE PARALLEL WITH AND DISTANT 70 FEET SOUTHWESTERLY FROM THE CID LINE OF THE HALF MOON BAY AND PESCADERO, ROAD IV-SM-56-C, SAID POINT BEING DISTANT 70.00 FEET SOUTHWESTERLY, AT RIGHT ANGLES FROM ENGINEERS STATION 117+28.19 ON SAID C10 LINE; THENCE ALONG SAID PARALLEL LINE S. 32' ENGINEERS STATION 117+28.19 ON SAID CIO LINE; THENCE ALONG SAID PARALLEL LINE S. 32° O7' 55" E., 10.36 FEET; THENCE N. 73' 03' 45" E., 181.17 FEET, TO A LINE PARALLEL WITH AND DISTANT 10 FEET SOUTHERLY, AT RIGHT ANGLES, FROM SAID NORTHERLY LINE; THENCE ALONG LAST SAID PARALLEL LINE N. 75° 21' 18" E., 356.48 FEET, TO SAID CENTERLINE; THENCE ALONG SAID CENTERLINE, N. 8' 54' 28" W., 10.05 FEET, TO THE POINT OF COMMENCEMENT.

PARCEL FIVE

ALL THAT CERTAIN PARCEL OF LAND LYING BETWEEN THE TOP OF THE BLUFF AND THE MEAN ALL THAT CERTAIN PARCEL OF LAND LINKS DETIMEENT THE TOP OF THE BUJFF AND THE MEAN HIGH TIDE OF THE FACIFIC OCCAN; BOUNDED ON THE NORTH BY THE WESTERLY EXTENSION OF THE NORTHERLY LINE OF THE LANDS DESCRIBED IN DEED FROM MACKAY RADIO AND TELEGRAPH COMPANY, A CORPORATION OF THE STATE OF CALIFORNIA, TO MACKAY RADIO AND TELEGRAPH COMPANY, A CORPORATION OF THE STATE OF DELAWARE, DATED DECEMBER 31, 1943 AND RECORDED AUGUST 26, 1946 IN BOOK 1306 OFFICIAL RECORDS OF SAN MATEO COUNTY, PAGE 140 (22036-G), AND BOUNDED ON THE SOUTH BY THE WESTERLY EXTENSION OF THE SOUTHERLY LINE OF SAID LANDS DESCRIBED IN DEED RECORDED AUGUST 26, 1946 (22036-G) OF OFFICIAL RECORDS.

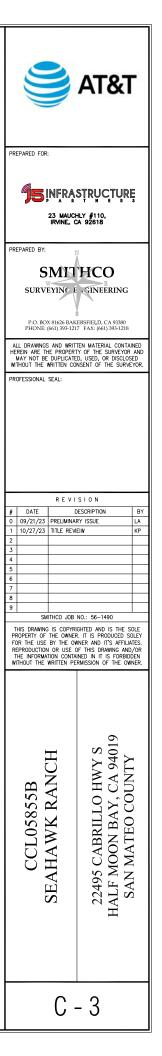
APN: 066-310-220 AND JPN NO. 066-031-310-20A

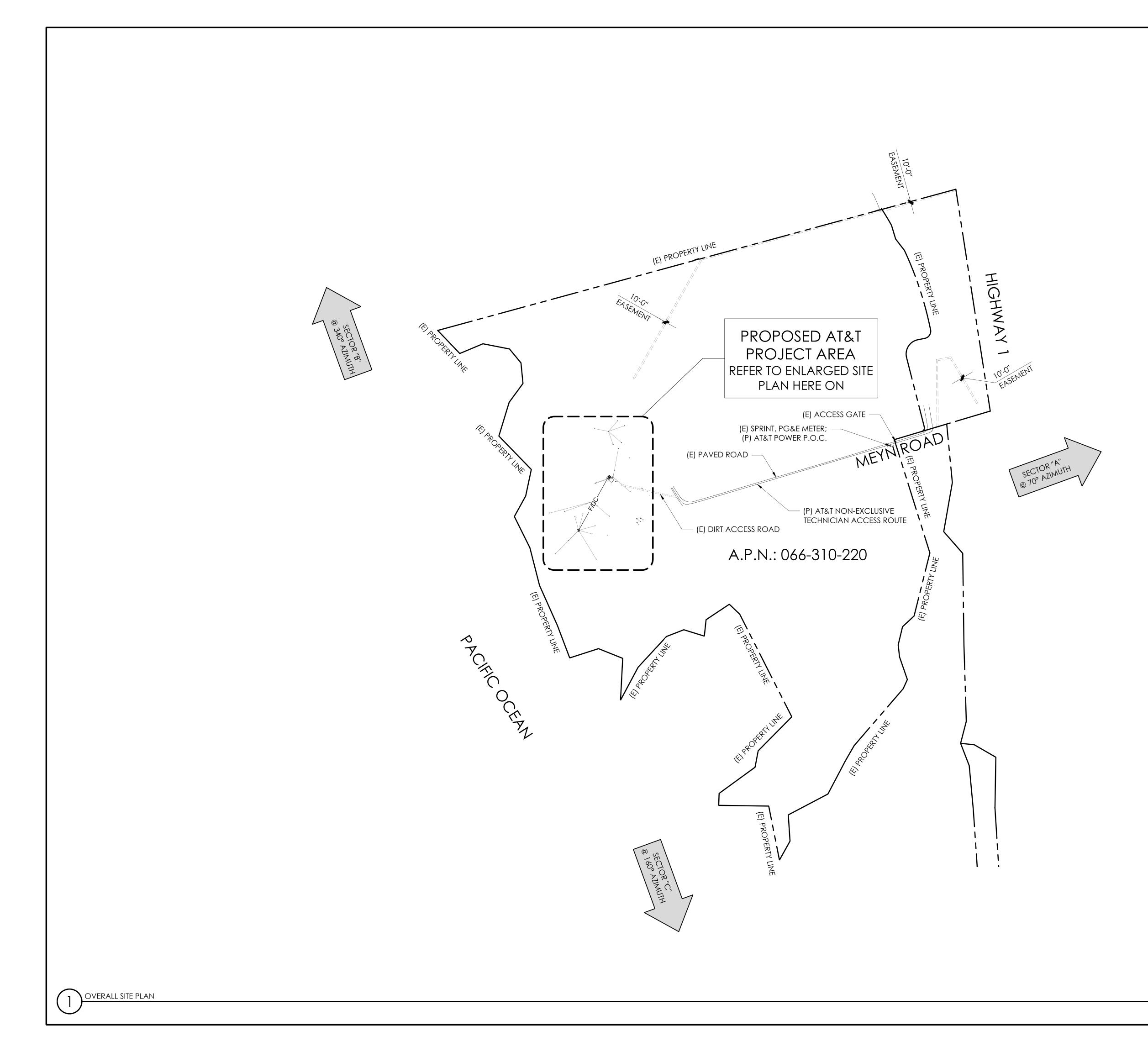
4. ASSURANCES:

4. ASSURANCES: ACCORDING TO THE PUBLIC RECORDS AS OF THE DATE OF GUARANTEE, A. TITLE TO THE ESTATE OR INTEREST IN THE LAND IS VESTED IN: SEAHAWK RANCH CORPORATION, A SOUTH DAKOTA CORPORATION B. TITLE TO THE ESTATE OR INTEREST IS SUBJECT TO DEFECTS, LIENS, OR ENCUMBRANCES SHOWN IN SCHEDULE B WHICH ARE NOT NECESSARILY SHOWN IN THE ORDER OF THEIR PRIORITY.

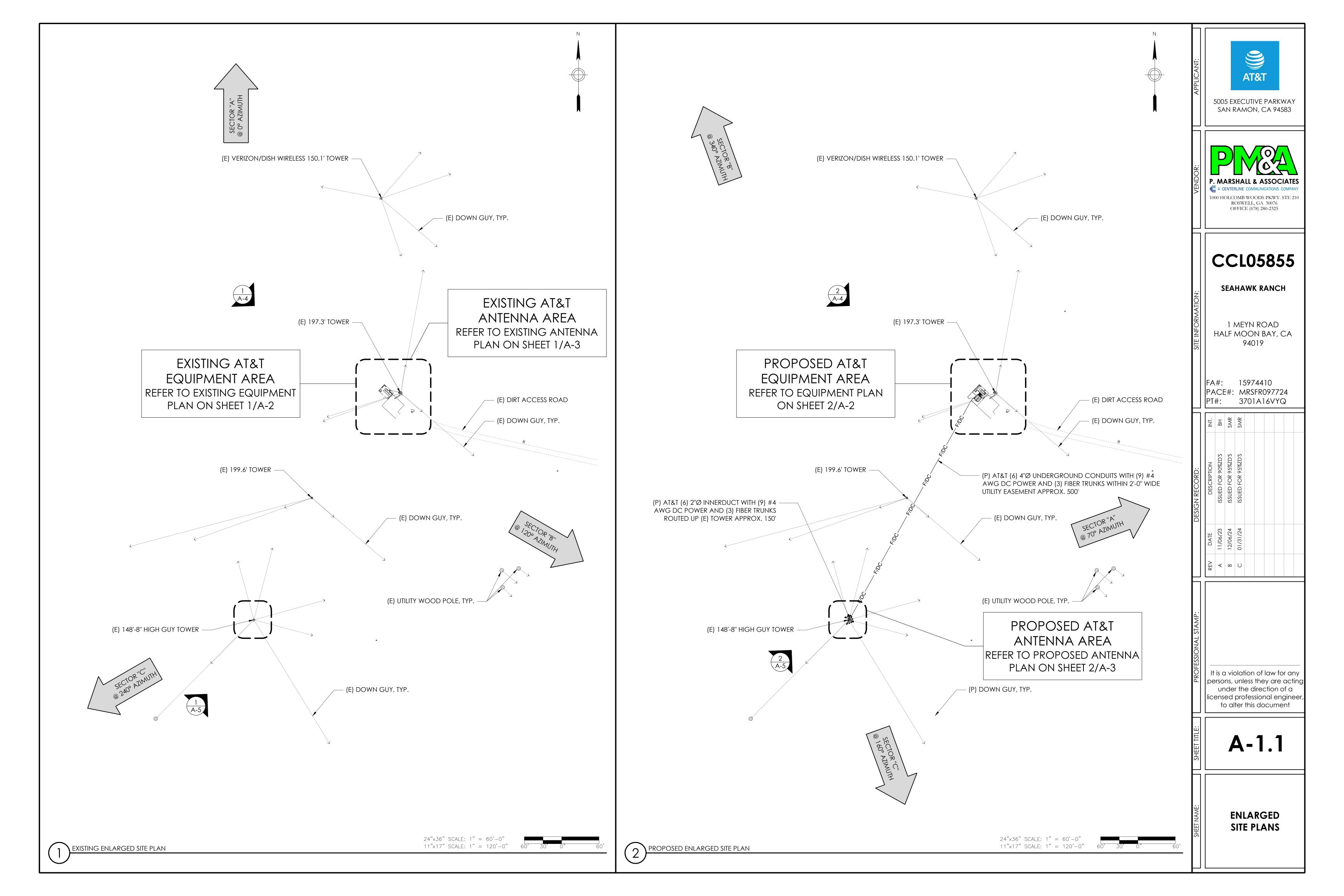
EASEMENT(S) PER TITLE REPORT:

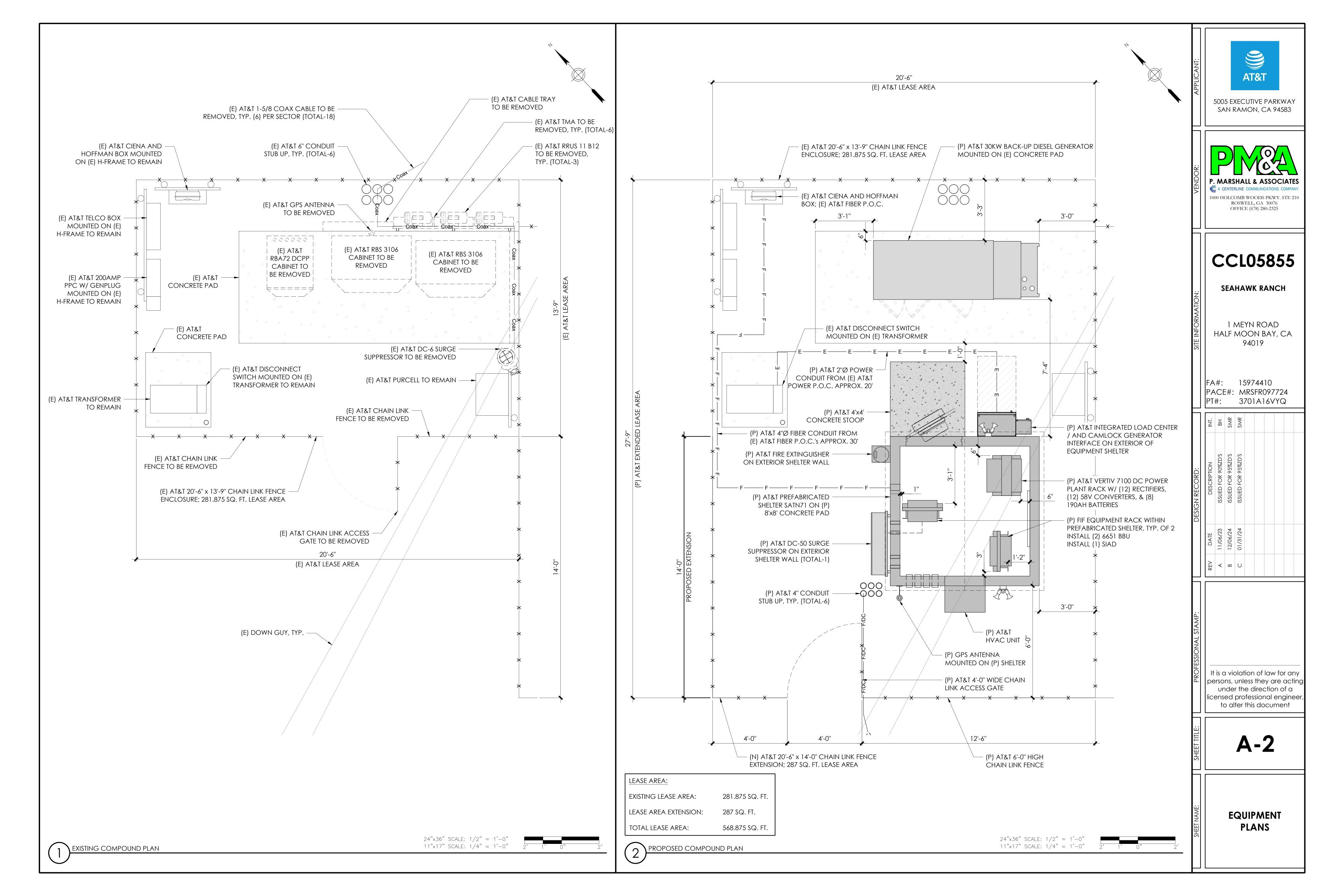
- 3. AN EASEMENT FOR POLES AND WIRES FOR TRANSMISSION OF ELECTRICITY AND INCIDENTAL PURPOSES, RECORDED JUNE 13,1921 AS BOOK 15, PAGE 289 OF OFFICIAL RECORDS. IN FAVOR OF: GREAT WESTERN POWER COMPANY AFFECTS: AS DESCRIBED THEREIN
- THE LOCATION OF THE EASEMENT CANNOT BE DETERMINED FROM RECORD INFORMATION. <<<
- 4. AN EASEMENT FOR RIGHT OF WAY FOR DISTRIBUTION OF ELECTRICITY AND INCIDENTAL PURPOSES. RECORDED JULY 18, 1925 AS BOOK 177, PAGE 273 OF OFFICIAL RECORDS. IN FAVOR OF: GREAT WESTERN POWER COMPANY OF CALIFORNIA, A CALIFORNIA CORPORATION AFFECTS: AS DESCRIBED THEREIN >>> THE LOCATION OF THE EASEMENT CANNOT BE DETERMINED FROM RECORD INFORMATION. <<<
- 5. A WAIVER OF ANY CLAIMS FOR DAMAGES BY REASON OF THE LOCATION, CONSTRUCTION, LANDSCAPING OR MAINTENANCE OF A CONTIGUOUS FREEWAY, HIGHWAY OR ROADWAY, AS CONTAINED IN THE DOCUMENT RECORDED JUNE 22, 1950 AS BOOK 1882, PAGE 409 OF OFFICIAL RECORDS.
- 6. AN EASEMENT FOR COMMUNICATION FACILITIES AND INCIDENTAL PURPOSES, RECORDED DECEMBER 01, 1967 AS BOOK 5400, PAGE 420 OF OFFICIAL RECORDS. IN FAVOR OF: THE PACIFIC TELEPHONE AND TELEGRAPH COMPANY AFFECTS: AS DESCRIBED THEREIN
- 7. AN UNRECORDED LEASE DATED AUGUST 28, 1999, EXECUTED BY SEAHAWK RANCH CORPORATION, A SOUTH DAKOTA CORPORATION AS LESSOR AND SPRINT SPECTRUM L.P., A DELAWARE LIMITED PARTNERSHIP AS LESSEF, AS DISCLOSED BY A MEMORANDUM OF AGREEMENT RECORDED DECEMBER 31, 1999 AS INSTRUMENT NO. 1999–212613 OF OFFICIAL RECORDS. DEFECTS, LIENS, ENCUMBRANCES OR OTHER MATTERS AFFECTING THE LEASEHOLD ESTATE, WHETHER OR NOT SHOWN BY THE PUBLIC RECORDS. >>> SUPPORTING DOCUMENTS ILLEGIBLE <<<
- 8. AN UNRECORDED LEASE DATED AUGUST 13, 2014, EXECUTED BY SEAHAWK RANCH CORPORATION, A SOUTH DAKOTA CORPORATION AS LESSOR AND GTE MOBILNET OF CALIFORNIA LIMITED PARTNERSHIP, A CALIFORNIA LIMITED PARTNERSHIP, D/B/A VERIZON WIRELESS, BY CELLCO PARTNERSHIP, ITS GENERAL PARTNER AS LESSER, AS DISCLOSED BY A MEMORANDUM OF OPTION AND LAND AND TOWER LEASE AGREEMENT RECORDED OCTOBER 16, 2014 AS INSTRUMENT NO. 2014–094138 OF OFFICIAL RECORDS. DEFECTS, LIENS, ENCUMBRANCES OR OTHER MATTERS AFFECTING THE LEASEHOLD ESTATE, WHETHER OR NOT SHOWN BY THE PUBLIC RECORDS.
 >>> NOT PLOTTABLE UNDERLYING DOCUMNETS NOT PROVIDED <<</p>
- 9. A RIGHT OF FIRST REFUSAL IN FAVOR OF GTE MOBILINET OF CALIFORNIA LIMITED PARTNERSHIP. A CALIFORNIA LIMITED PARTNERSHIP, D/B/A VERIZON WRELESS, BY CELLCO PARTNERSHIP, ITS GENERAL PARTNER AS CONTAINED IN OR DISCLOSED BY A DOCUMENT RECORDED OCTOBER 16, AS INSTRUMENT NO. 2014-094138 OF OFFICIAL RECORDS.
- 10. AN OPTION IN FAVOR OF GTE MOBILINET OF CALIFORNIA LIMITED PARTNERSHIP, A CALIFORNIA AN OPTION IN FAVOR OF GTE MOBILINET OF CALLOWING LIMITED PARTNERSHIP, A CALLOWING LIMITED PARTNERSHIP, D/B/A VERIZON WIRELESS, BY CELLCO PARTNERSHIP, ITS GENERAL PARTNER AS CONTAINED IN OR DISCLOSED BY A DOCUMENT RECORDED OCTOBER 16, 2014 AS INSTRUMENT NO. 2014–094138 OF OFFICIAL RECORDS. >>> NOT FLOTTABLE – UNDERL'ING DOCUMENTS NOT PROVIDED <<<
- 11. A DOCUMENT ENTITLED MEMORANDUM OF THIRD AMENDMENT TO LEASE RECORDED APRIL 22, 2019 AS INSTRUMENT NO. 2019-028960 OF OFFICIAL RECORDS.

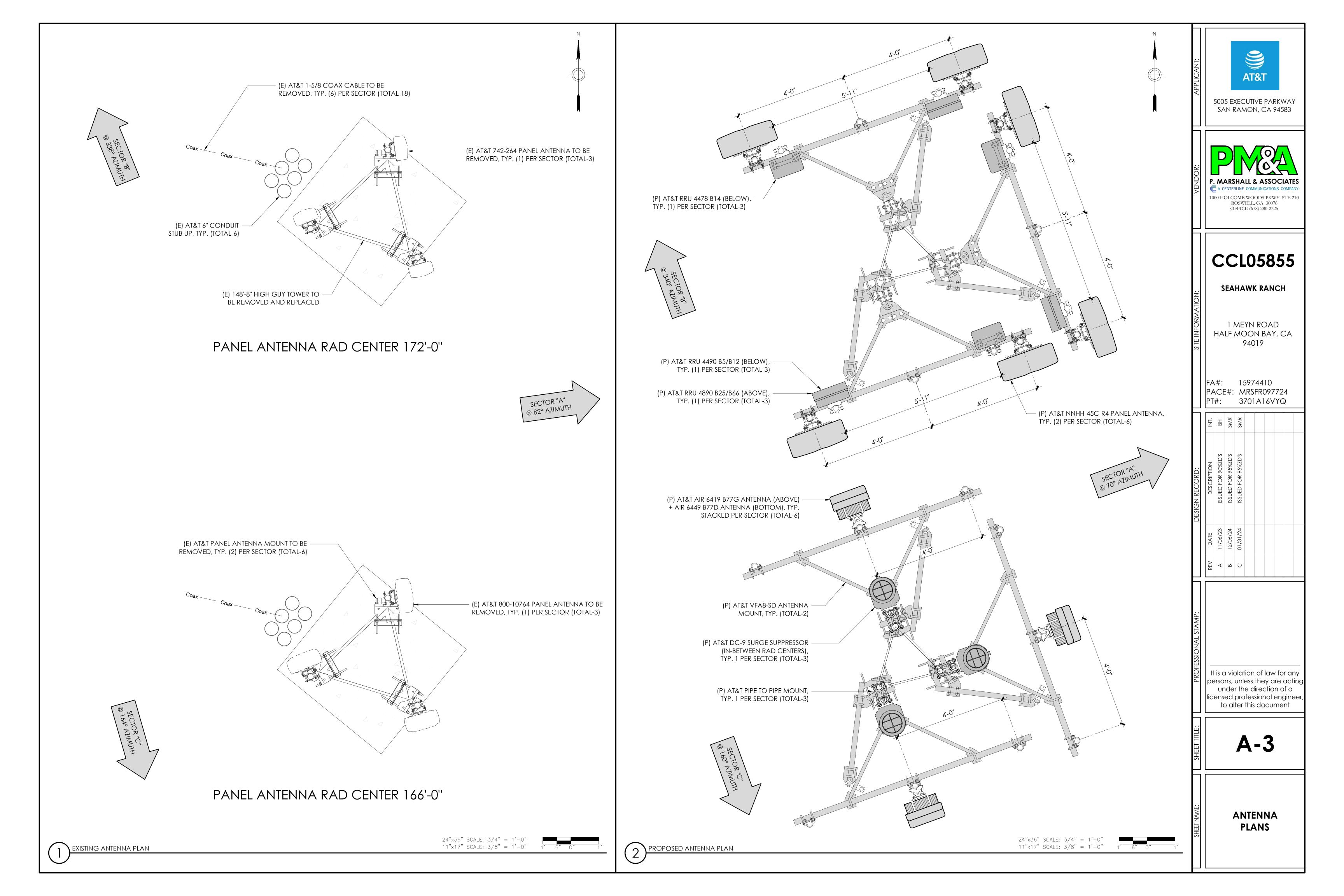




Z	APPLICANT:	AT&T 5005 EXECUTIVE PARKWAY SAN RAMON, CA 94583
	VENDOR:	P. MARSHALL & ASSOCIATES Image: Constraint of the state
	SITE INFORMATION:	CCLO5855 SEAHAWK RANCH I MEYN ROAD HALF MOON BAY, CA 94019
		FA#: 15974410 PACE#: MRSFR097724 PT#: 3701A16VYQ
	DESIGN RECORD:	DATE DESCRIPTION INT. 11/06/23 ISSUED FOR 90%ZD'S BH 12/06/24 ISSUED FOR 95%ZD'S SMR 01/31/24 ISSUED FOR 95%ZD'S SMR 01/31/24 ISSUED FOR 95%ZD'S SMR
	PROFESSIONAL STAMP:	Image: Image
	SHEET TITLE:	A-1
24"x36" SCALE: 1" = 300'-0" 11"x17" SCALE: 1" = 600'-0" 300' 150' 0" 300'	SHEET NAME:	OVERALL SITE PLAN







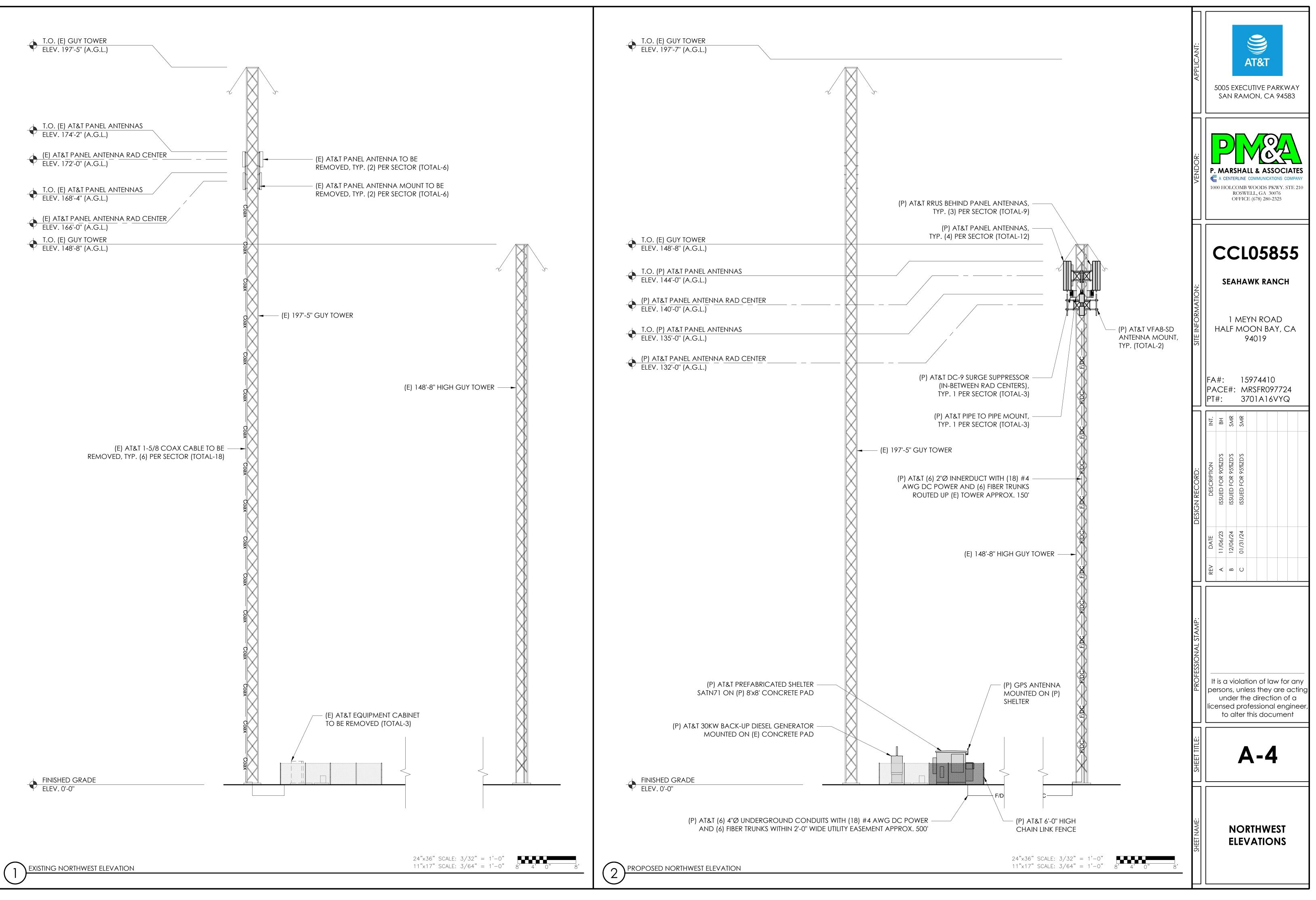
		An	tenna	- F	RRU	Additional Anter	ina Information	Line	nformation
Position	Use	Туре	Technology	Exi	isting	Azimuth	RAD Center	Соах	Power/Fiber
	Swap/New	Existing	Existing	RRU Type	RRU Location	Existing	Existing	Existing	Existing
				ALPHA					
	TO BE	Kathrein	UMTS 850	NONE	N/A	82	172		
	REMOVED	742-264	UMTS 1900						
1									
								(6) 1-5/8"	
	TO BE	Kathrein	LTE 700	RRUS 11	BOTTOM	82	166		Se
-	REMOVED	800-10764	GSM 850						able
2									k câ
									trun
				BETA					(0) 0.4" dia fiber trunk cables
	TO BE	Kathrein	UMTS 850	NONE	N/A	338	172		a fi
	REMOVED		UMTS 1900						- di
1									0.4
									(0)
									+ S
	TO BE	Kathrein	LTE 700	RRUS 11	воттом	338	166	(6) 1-5/8"	ple
	REMOVED	800-10764	GSM 850						× ca
2									'un
									er tı
									(0) 0.8" dia power trunk cables +
				GAMMA	1			1	ia p
	TO BE	Kathrein	UMTS 850	NONE	N/A	164	172		3" d
	REMOVED	742-264	UMTS 1900						0.8
1									(0)
								(6) 1-5/8"	
		Kathrein	LTE 700	RRUS 11	BOTTOM	164	166		
•	REMOVED	800-10764	GSM 850						
2									

EXISTING RF SCHEDULE

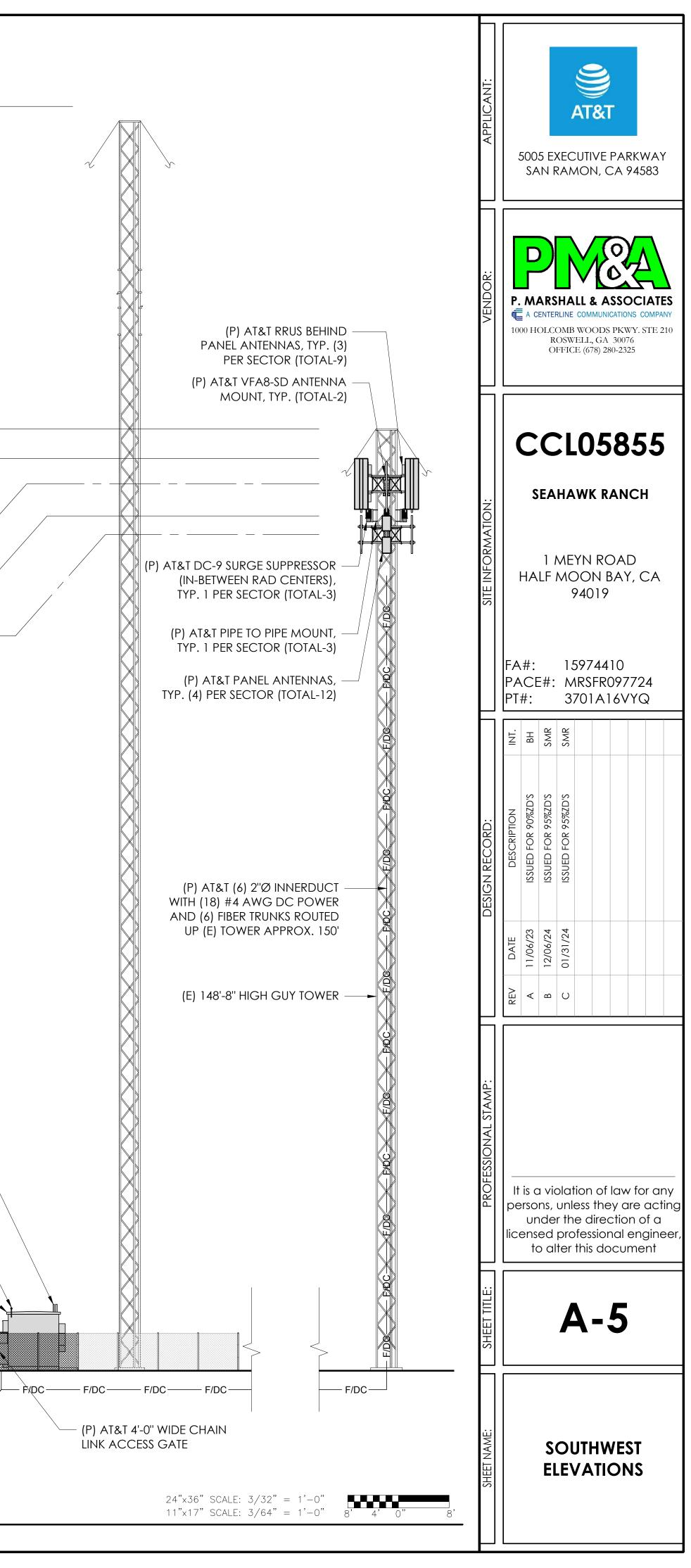
				<u>NO</u> (E) /		THS ARE ESTIMATE	d and are to	BE VERIFIED BY RI		5005 EXECUTIVE PARK SAN RAMON, CA 94
					Additional Ar	ntenna Location	Line Inf	ormation	DOR:	
Position	Anter Type	nna Technology	Type	Location	Azmiuth	Rad Center	Coax Cables Final	Power/Fiber Final	VEND	
		Technology								1000 HOLCOMB WOODS PKWY. ROSWELL, GA 30076 OFFICE (678) 280-2325
1	NNHH-45C-R4 COMMSCOPE	LTE 700 LTE 1900 5G 1900 LTE AWS	(1) RRUS 4490 B5/B12 (1) RRUS 4890 B25/B66	ΤΟΡ ΤΟΡ	70	140'-0"	4	DC POWER NKS R TRUNK		
2	NNHH-45C-R4 COMMSCOPE	LTE FNET	(1) RRUS 4478 B14	ТОР	70	140'-0"	N/A	(3) #4 AWG D TRUNH (1) FIBER T		CCL0585
				BETA					ż	SEAHAWK RANC
1	NNHH-45C-R4 COMMSCOPE	LTE 700 LTE 1900 5G 1900 LTE AWS	(1) RRUS 4490 B5/B12 (1) RRUS 4890 B25/B66	ТОР ТОР	340	140'-0"	A	DC POWER NKS R TRUNK	SITE INFORMATION:	1 MEYN ROAD HALF MOON BAY,
2	NNHH-45C-R4 COMMSCOPE	LTE FNET	(1) RRUS 4478 B14	ТОР	340	140'-0"	A/N	(3) #4 AWG DC I TRUNKS (1) FIBER TRI	SITE	94019
			G/							FA#: 15974410 PACE#: MRSFR09772
1	NNHH-45C-R4 COMMSCOPE	LTE 700 LTE 1900 5G 1900 LTE AWS	(1) RRUS 4490 B5/B12 (1) RRUS 4890 B25/B66	ТОР ТОР	160	140'-0"	4	DC POWER NKS R TRUNK		PT#: 3701A16VY
2	NNHH-45C-R4 COMMSCOPE	LTE FNET	(1) RRUS 4478 B14	ТОР	160	140'-0"	N/A	(3) #4 AWG DC F TRUNKS (1) FIBER TRI		RIPTION DR 90%ZD'S DR 95%ZD'S DR 95%ZD'S
						ntenna Location		ormation	DESIGN RECORD	DESCRIPT ISSUED FOR 9 ISSUED FOR 9 ISSUED FOR 9
Position	Anter	-	RRUS		Azmiuth	Rad Center	Coax Cables	Power/Fiber	ß	
	Туре	Technology	Type	Location			Final	Final		DATE 11/06/23 12/06/24 01/31/24
3	AIR6419 B77G ERICSSON (ABOVE) + AIR6449 B77D ERICSSON (BELOW)	5G DoD 5G CBAND	N/A	N/A	70	132'-0"	N/A	N/A		REV 11, 11, 12, 12, 12, 12, 12, 12, 12, 12,
	· · · ·			ВЕТА						
3	AIR6419 B77G ERICSSON (ABOVE) + AIR6449 B77D ERICSSON (BELOW)	5G DoD 5G CBAND	N/A	N/A	340	132'-0"	N/A	N/A	SSIONAL STAMP:	
		1		AMMA		1	· · · · · · · · · · · · · · · · · · ·		AAL S	
3	AIR6419 B77G ERICSSON (ABOVE) + AIR6449 B77D ERICSSON (BELOW)	5G DoD 5G CBAND	N/A	N/A	160	132'-0"	N/A	N/A	ROFE	It is a violation of law for persons, unless they are

				<u>NOT</u> (E) <i>A</i>		HS ARE ESTIMATE	D AND ARE TO	BE VERIFIED BY R	F.	5005 EXECUTIVE PARKWA SAN RAMON, CA 94583
					Additional An	tenna Location	Line Inf	ormation	DOR:	
osition	Anten	1	RRUS		Azmiuth	Rad Center	Coax Cables	Power/Fiber	VEND	P. MARSHALL & ASSOCIAT
	Туре	Technology	Type ALP	Location HA			Final	Final		1000 HOLCOMB WOODS PKWY. STE ROSWELL, GA 30076
1	NNHH-45C-R4 COMMSCOPE	LTE 700 LTE 1900 5G 1900 LTE AWS	(1) RRUS 4490 B5/B12 (1) RRUS 4890 B25/B66	ТОР ТОР	70	140'-0"	N/A	DC POWER JNKS R TRUNK		OFFICE (678) 280-2325
2	NNHH-45C-R4 COMMSCOPE	LTE FNET	(1) RRUS 4478 B14	ТОР	70	140'-0"	Z	(3) #4 AWG D0 TRUNK (1) FIBER T		CCL05855 SEAHAWK RANCH
		I	BET			I			:NO	
1	NNHH-45C-R4 COMMSCOPE	LTE 700 LTE 1900 5G 1900 LTE AWS	(1) RRUS 4490 B5/B12 (1) RRUS 4890 B25/B66	тор тор	340	140'-0"	N/A	awg DC Power Trunks Fiber Trunk	SITE INFORMATION:	1 MEYN ROAD HALF MOON BAY, CA 94019
2	NNHH-45C-R4 COMMSCOPE	LTE FNET	(1) RRUS 4478 B14	ТОР	340	140'-0"	Z	(3) #4 AWG E TRUN (1) FIBER	SIT	
		-	GAM							FA#: 15974410 PACE#: MRSFR097724
1	NNHH-45C-R4 COMMSCOPE	LTE 700 LTE 1900 5G 1900 LTE AWS	(1) RRUS 4490 B5/B12 (1) RRUS 4890 B25/B66	ТОР ТОР	160	140'-0"	N/A	wg DC Power Trunks -Iber Trunk		PT#: 3701A16VYQ
2	NNHH-45C-R4 COMMSCOPE	LTE FNET	(1) RRUS 4478 B14	ТОР	160	140'-0"	Z	(3) #4 AWG D TRUN (1) FIBER	RD:	90%ZD'S 95%ZD'S 95%ZD'S
sition	Anten Type AIR6419 B77G ERICSSON (ABOVE) + AIR6449 B77D	Technology 5G DoD 5G CBAND	RRUS Type ALP	Location HA N/A	Additional An Azmiuth 70	tenna Location Rad Center 132'-0"	Line Inf Coax Cables Final	ormation Power/Fiber Final	DESIGN RECO	REV DATE DESCRIPTION A 11/06/23 ISSUED FOR 90%ZD'S B 12/06/24 ISSUED FOR 95%ZD'S C 01/31/24 ISSUED FOR 95%ZD'S Y 01/31/24 ISSUED FOR 95%ZD'S
	ERICSSON (BELOW)						2	2		
			BE1	<u> </u> ГА						
3	AIR6419 B77G ERICSSON (ABOVE) + AIR6449 B77D ERICSSON (BELOW)	5G DoD 5G CBAND	N/A	N/A	340	132'-0"	N/A	N/A	STAMP:	
			GAM						AAL	
3	AIR6419 B77G ERICSSON (ABOVE) + AIR6449 B77D ERICSSON (BELOW)	5G DoD 5G CBAND	N/A	N/A	160	132'-0"	N/A	N/A	Professional stamp	It is a violation of law for a persons, unless they are ac

RF SCHEDULES



• T.O. (E) GUY TOWER ELEV. 197'-5" (A.G.L.)		T.O. (E) GUY TOWER ELEV. 197'-7" (A.G.L.)
 T.O. (E) AT&T PANEL ANTENNAS ELEV. 174'-2" (A.G.L.) (E) AT&T PANEL ANTENNA RAD CENTER ELEV. 172'-0" (A.G.L.) T.O. (E) AT&T PANEL ANTENNAS ELEV. 168'-4" (A.G.L.) (E) AT&T PANEL ANTENNA RAD CENTER ELEV. 166'-0" (A.G.L.) 	(E) AT&T PANEL ANTENNA TO BE REMOVED, TYP. (2) PER SECTOR (TOTAL-6) (E) AT&T PANEL ANTENNA MOUNT TO BE REMOVED, TYP. (2) PER SECTOR (TOTAL-6)	
(E) AT&T 1-5/8 COAX CABLE TO BE	(E) 148'-8" HIGH GUY TOWER	 T.O. (E) GUY TOWER ELEV. 148'-8" (A.G.L.) T.O. (P) AT&T PANEL ANTENNAS ELEV. 144'-0" (A.G.L.) (P) AT&T PANEL ANTENNA RAD CENTER ELEV. 140'-0" (A.G.L.) T.O. (P) AT&T PANEL ANTENNAS ELEV. 135'-0" (A.G.L.) (P) AT&T PANEL ANTENNA RAD CENTER (P) AT&T PANEL ANTENNA RAD CENTER ELEV. 135'-0" (A.G.L.)
REMOVED, TYP. (6) PER SECTOR (TOTAL-18)		
(E) AT&T EQUIPMENT CABINET TO BE REMOVED (TOTAL-3)		(P) AT&T 30KW BACK-UP DIESEL GENERATOR MOUNTED ON (E) CONCRETE PAD (P) GPS ANTENNA MOUNTED ON (P) SHELTER (P) AT&T PREFABRICATED SHELTER SATN71 ON (P) 8'x8' CONCRETE PAD (P) AT&T 6'-0" HIGH —
(E) AT&T CHAIN LINK FENCE TO BE REMOVED		 (P) AT&T 0-0 THOTT CHAIN LINK FENCE FINISHED GRADE ELEV. 0'-0" (P) AT&T (6) 4"Ø UNDERGROUND CONDUITS WITH (18) #4 AWG DC POWER AND (6) FIBER TRUNKS WITHIN 2'-0" WIDE UTILITY EASEMENT APPROX. 500'
EXISTING SOUTHWEST ELEVATION	24"x36" SCALE: 3/32" = 1'-0" 11"x17" SCALE: 3/64" = 1'-0" 8' 4' 0" 8'	2 PROPOSED SOUTHWEST ELEVATION



ELECTRICAL INSTALLATION METHODS:

- 1. This installation shall comply with the currently adopted edition of the National Electrical Code and with utility company and local code requirements.
- 2. Install sufficient lengths of LFMC including all conduit fittings (nuts, reducing bushings, elbows, couplings, etc) necessary for connection from IMC or PVC conduit to the interior of the BTS cabinet.
- 3. Power, control and equipment ground wiring in tubing or conduit shall be single conductor (#14 AWG and larger), 600V, oil resistant THHN or THWN-2, Class B stranded copper cable rated for 90°C (wet and dry) operation; listed or labeled for the location and raceway system used.
- 4. Cut, coil and tape a 3 foot pigtail from end of LFMC for terminating by BTS equipment manufacturer
- 5. Supplemental equipment ground wiring located indoors shall be single conductor (#6 AWG and larger), 600V, oil resistant THHN or THWN-2 green insulation, Class B stranded copper cable rated for 90°C (wet and dry) operation, listed or labeled for the location and 31. Surfaces to be connected to ground raceway system used.
- 6. Supplemental equipment ground wiring located outdoors or below grade shall be single conductor #2 AWG solid, tinned, copper cable.
- 7. Power and control wiring, not in tubing or conduit, shall be multi-conductor, Type TC. Cable (#14 AWG and larger), 600V, oil resistant THHN or THWN-2, Class B, Stranded copper cable rated for 90°C (Wet or Dry) operation, with outer jacket listed or labeled for the location used.
- 8. Cables shall not be routed through ladder-style cable tray rungs
- 9. Raceway and cable tray shall be listed or labeled for electrical use in accordance with NEMA, UL, ANSI/IEEE and NEC.
- 10. New raceway or cable tray shall match the existing installation where possible
- 11. All power and grounding connections shall be crimp style, compression, wire lugs and wirenuts by Thomas and Betts (or equal). Lugs and wirenuts shall be rated for operation at no less than 75°C.
- 12.Each end of every power, grounding and T1 conductor and cable shall be labeled with color coded insulation or electrical tape. The identification method shall conform with NEC & OSHA and match existing installation requirements.
- 13. All electrical components shall be clearly labeled with engraved laminated plastic labels. All equipment shall be labeled with their voltage rating, phase configuration, wire configuration, power or ampacity rating and branch circuit ID numbers (panelboard and circuit identification).
- 14. All tie wraps shall be cut flush with approved cutting tool to remove sharp edges.
- 15. Rigid nonmetallic conduit (PVC Schedule 40 or PVC Schedule 80) shall be used underground, direct buried in areas of occasional light vehicle traffic or encased in reinforced concrete in areas of heavy vehicle traffic.
- 16. All conduit run above ground or exposed shall be LFMC, IMC or Rigid Steel.
- 17. Electrical metallic tubing (EMT) shall be used for concealed indoor locations.
- 18. Liquid tight flexible metallic conduit shall be used indoors and outdoors where vibration occurs or flexibility is needed.
- 19. Conduit and tubing fittings shall be threaded or compression type and approved for the location used. Setscrew fittings are not acceptable.
- 20.Cabinets, boxes and wireways shall be listed or labeled for electrical use in accordance with NEMA, UL, ANSI/IEEE and NEC.
- 21.Cabinets, boxes and wireways shall match the existing installation where possible.
- 22. Provide necessary tagging on the breakers, cables and distribution panels in accordance with applicable codes and standards to safeguard life and property.
- 23. The subcontractor shall review and inspect the existing facility grounding system and lightning protection system (as designed and installed) for strict compliance with the NEC. The site specific lightning protection code and general compliance with Telcordia and TIA grounding standards. The subcontractor shall report any violations or adverse findings to the contractor for resolution.
- 24. All electrode systems (including telecommunication, radio, lightning protection and AC power GES's) shall be bonded together at or below grade by two or more

copper bonding conductors in accordance with the NEC.

- 25.Perform IEEE fall-of-potential resistance to earth testing (per IEEE 1100 and 81) for new ground electrode systems. The subcontractor shall furnish and install supplemental ground electrodes as needed to achieve a test result of 5 ohms or less.
- 26.Metal raceway shall not be used as the NEC required equipment ground conductor. Stranded copper conductors with green insulation sized in accordance with the NEC shall be furnished and installed with the power circuits to BTS equipment.
- 27.Each indoor BTS cabinet frame shall be directly connected to the master ground bar with supplemental equipment ground wires #6 or larger.
- 28.Exothermic welds shall be used for all grounding connections below grade.
- 29. Approved antioxidant coatings (i.e. conductive gel or paste) shall be used on all compression and bolted ground connections.
- 30.ICE bridge bonding conductors shall be exothermically bonded or bolted to the bridge and the tower ground bar.
- conductors shall be cleaned to a bright surface at all connections.
- 32. Exposed ground connections shall be made with compression connectors which are then bolted to equipment using stainless steel hardware. Installation torque shall be per manufacturer's requirements.
- 33.DC power cables shall be Cobra COP-FLEX 2000, Flexible Class B or approved equal.

ELECTRICAL NOTES

GENERAL REQUIREMENTS:

- 1. ALL WORK AND MATERIALS SHALL BE IN ACCORDANCE WITH THE LATEST RULES AND REGULATIONS OF THE NATIONAL ELECTRICAL CODE AND ALL STATE AND LOCAL CODES. NOTHING IN THESE PLANS OR SPECIFICATIONS SHALL BE CONSTRUED AS TO PERMIT WORK NOT CONFORMING TO THE MOST STRINGENT OF THESE CODES. SHOULD CHANGES BE NECESSARY IN THE DRAWINGS OR SPECIFICATIONS TO MAKE THE WORK COMPLY WITH THESE REQUIREMENTS, THE CONTRACTOR SHALL IMMEDIATELY NOTIFY THE ARCHITECT IN WRITING AND CEASE WORK ON PARTS OF THE CONTRACT WHICH ARE AFFECTED.
- 2. THE CONTRACTOR SHALL MAKE A SITE VISIT PRIOR TO BIDDING AND CONSTRUCTION TO VERIFY ALL EXISTING CONDITIONS AND SHALL NOTIFY ARCHITECT IMMEDIATELY UPON DISCOVERY OF ANY DISCREPANCIES. THE CONTRACTOR ASSUMES ALL LIABILITY FOR FAILURE TO COMPLY WITH THIS PROVISION.
- 3. THE EXTENT OF THE WORK IS INDICATED BY THE DRAWINGS. SCHEDULES, AND SPECIFICATIONS AND IS SUBJECT TO THE TERMS AND CONDITIONS OF THE CONTRACT. THE WORK SHALL CONSIST OF FURNISHING ALL LABOR, EQUIPMENT, MATERIALS, AND SUPPLIES NECESSARY FOR A COMPLETE AND OPERATIONAL ELECTRICAL SYSTEM. THE WORK SHALL ALSO INCLUDE THE COMPLETION OF ALL ELECTRICAL WORK NOT MENTIONED OR SHOWN WHICH IS NECESSARY FOR SUCCESSFUL OPERATION OF ALL SYSTEMS.
- 4. THE CONTRACTOR SHALL PREPARE A BID FOR A COMPLETE AND OPERATIONAL SYSTEM, WHICH INCLUDES THE COST FOR MATERIAL AND LABOR.
- 5. WORKMANSHIP AND NEAT APPEARANCE SHALL BE AS IMPORTANT AS THE OPERATION. DEFECTIVE OR DAMAGED MATERIALS SHALL BE REPLACED OR REPAIRED PRIOR TO FINAL ACCEPTANCE IN A MANNER ACCEPTABLE TO OWNER AND ENGINEER.
- 6. COMPLETE THE ENTIRE INSTALLATION AS SOON AS THE PROGRESS OF THE WORK WILL PERMIT. ARRANGE ANY OUTAGE OF SERVICE WITH THE OWNER AND BUILDING MANAGER IN ADVANCE. MINIMIZE DOWNTIME ON THE BUILDING ELECTRICAL SYSTEM.
- 7. THE ENTIRE ELECTRICAL SYSTEM INSTALLED UNDER THIS CONTRACT SHALL BE DELIVERED IN PROPER WORKING ORDER. REPLACE, WITHOUT ADDITIONAL COST TO THE OWNER, ANY DEFECTIVE MATERIAL AND EQUIPMENT WITHIN ONE YEAR FROM THE DATE OF FINAL ACCEPTANCE.
- 8. ANY ERROR, OMISSION OR DESIGN DISCREPANCY ON THE DRAWINGS SHALL BE BROUGHT TO THE ATTENTION OF THE ENGINEER FOR CLARIFICATION OR CORRECTION BEFORE CONSTRUCTION.
- 9. "PROVIDE" INDICATES THAT ALL ITEMS ARE TO BE FURNISHED, INSTALLED AND CONNECTED IN PLACE.
- 10. CONTRACTOR SHALL SECURE ALL NECESSARY BUILDING PERMITS AND PAY ALL REQUIRED FEES

EQUIPMENT LOCATION:

- 1. THE DRAWINGS INDICATE DIAGRAMMATICALLY THE DESIRED LOCATIONS OR ARRANGEMENTS OF CONDUIT RUNS, OUTLETS, EQUIPMENT, ETC., AND ARE TO BE FOLLOWED AS CLOSELY AS POSSIBLE. PROPER JUDGEMENT MUST BE EXERCISED IN EXECUTING THE WORK SO AS TO SECURE THE BEST POSSIBLE INSTALLATION IN THE AVAILABLE SPACE LIMITATIONS OR INTERFERENCE OF STRUCTURE CONDITIONS ENCOUNTERED.
- 2. IN THE EVENT CHANGES IN THE INDICATED LOCATIONS OR ARRANGEMENTS ARE NECESSARY, DUE TO FIELD CONDITIONS IN THE BUILDING CONSTRUCTION OR REARRANGEMENT OF FURNISHINGS OR EQUIPMENT, SUCH CHANGES SHALL BE MADE WITHOUT COST, PROVIDING THE CHANGE IS ORDERED BEFORE THE CONDUIT RUNS, ETC., AND WORK DIRECTLY CONNECTED TO THE SAME IS INSTALLED AND NO EXTRA MATERIALS ARE REQUIRED.
- 3. LIGHTING FIXTURES ARE SHOWN IN THEIR APPROXIMATE LOCATIONS ONLY. COORDINATE THE FIXTURE LOCATION WITH MECHANICAL EQUIPMENT TO AVOID INTERFERENCE.
- 4. COORDINATE THE WORK OF THIS SECTION WITH THAT OF ALL OTHER TRADES, WHERE CONFLICTS OCCUR, CONSULT WITH THE RESPECTIVE CONTRACTOR AND COME TO AGREEMENT AS TO CHANGES NECESSARY, OBTAIN WRITTEN ACCEPTANCE FROM ENGINEER FOR THE PROPOSED CHANGES BEFORE PROCEEDING.

SHOP DRAWINGS:

1. N/A UNLESS NOTED OTHERWISE.

SUBSTITUTIONS:

1. NO SUBSTITUTIONS ARE ALLOWED

TESTS:

1. BEFORE FINAL ACCEPTANCE OF WORK, THE CONTRACTOR SHALL INSURE THAT ALL EQUIPMENT, SYSTEMS, FIXTURES, ETC., ARE WORKING SATISFACTORILY AND TO THE INTENT OF THE DRAWINGS.

PERMITS:

1. THE CONTRACTOR SHALL BE RESPONSIBLE FOR TAKING OUT AND PAYING FOR ALL REQUIRED PERMITS, INSPECTION AND EXAMINATION WITHOUT ADDITIONAL EXPENSE TO THE OWNER.

GROUNDING:

- 1. THE CONTRACTOR SHALL PROVIDE A COMPLETE, AND APPROVED GROUNDING SYSTEM INCLUDING ELECTRODES, ELECTRODE CONDUCTOR, BONDING CONDUCTORS, AND EQUIPMENT CONDUCTORS AS REQUIRED BY ARTICLE 250 OF THE NATIONAL ELECTRICAL CODE.
- 2. CONDUITS CONNECTED TO EQUIPMENT AND DEVICES SHALL BE METALLICALLY JOINED TOGETHER TO PROVIDE EFFECTIVE ELECTRICAL CONTINUITY.
- 3. FEEDERS AND BRANCH CIRCUIT WIRING INSTALLED IN A NONMETALLIC CONDUIT SHALL INCLUDE A CODE SIZED GROUNDING CONDUCTOR HAVING GREEN INSULATION. THE GROUND CONDUCTOR SHALL BE PROPERLY CONNECTED AT BOTH ENDS TO MAINTAIN ELECTRICAL CONTINUITY.
- 4. REFER TO GROUND BUS DETAILS. PROVIDE NEW GROUND SYSTEM COMPLETE WITH CONDUCTORS, GROUND ROD AND DESCRIBED TERMINATIONS.
- 5. ALL GROUNDING CONDUCTORS SHALL BE SOLID TINNED COPPER AND ANNEALED #2 UNLESS NOTED OTHERWISE.
- 6. ALL NON-DIRECT BURIED TELEPHONE EQUIPMENT GROUND CONDUCTORS SHALL BE #2 STRANDED THHN (GREEN) INSULATION.
- 7. ALL GROUND CONNECTIONS SHALL BE MADE WITH "HYGROUND" COMPRESSION SYSTEM BURNDY CONNECTORS EXCEPT WHERE NOTED OTHERWISE.
- 8. PAINT AT ALL GROUND CONNECTIONS SHALL BE REMOVED.
- 9. GROUNDING SYSTEM RESISTANCE SHALL NOT EXCEED 25 OHMS. IF THE RESISTANCE VALUE IS EXCEEDED, NOTIFY THE OWNER FOR FUTURE INSTRUCTION ON METHODS FOR REDUCING THE RESISTANCE VALUE. SUBMIT TEST REPORTS AND FURNISH TO SMART SMR ONE COMPLETE SET OF PRINTS SHOWING "INSTALLED WORK".

UTILITY SERVICE:

- 1. TELEPHONE AND ELECTRICAL METERING FACILITIES SHALL CONFORM TO THE REQUIREMENTS OF THE SERVING UTILITY COMPANIES. CONTRACTOR SHALL VERIFY SERVICE LOCATIONS AND REQUIREMENTS. SERVICE INFORMATION WILL BE FURNISHED BY THE SERVING UTILITIES.
- 2. CONFORM TO ALL REQUIREMENTS OF THE SERVING UTILITY COMPANIES.

PRODUCTS:

1. ALL MATERIALS SHALL BE NEW, CONFORMING WITH NEC, ANSI, NEMA, AND THEY SHALL BE U.L. LISTED AND LABELED.

2. CONDUIT:

- A) RIGID CONDUIT SHALL BE U.L. LABEL GALVANIZED ZINC COATED WITH ZINC INTERIOR AND SHALL BE USED WHEN INSTALLED IN OR UNDER CONCRETE SLABS, IN CONTACT WITH THE EARTH, UNDER PUBLIC ROADWAYS, IN MASONRY WALLS OR EXPOSED ON BUILDING EXTERIOR, RIGID CONDUIT IN CONTACT WITH EARTH SHALL BE 1/2 LAPPED WRAPPED WITH HUNTS WRAP PROCESS NO. 3.
 - B) ELECTRICAL METALLIC TUBING SHALL U.L. LABEL, FITTINGS SHALL BE COMPRESSION TYPE. EMT SHALL BE USED ONLY FOR INTERIOR RUNS.
 - C) FLEXIBLE METALLIC CONDUIT SHALL HAVE U.L. LISTED LABEL AND MAY BE USED WHERE PERMITTED BY CODE. FITTINGS SHALL BE "JAKE" OR "SQUEEZE" TYPE. SEAL TIGHT FLEXIBLE CONDUIT. ALL CONDUIT EXCESS OF SIX FEET IN LENGTH SHALL HAVE FULL SIZE GROUND WIRE.
 - D) CONDUIT RUNS MAY BE SURFACE MOUNTED IN CEILING OR WALLS UNLESS INDICATED OTHERWISE. CONDUIT INDICATED SHALL RUN PARALLEL OR AT RIGHT ANGLES TO CEILING, FLOOR OR BEAMS. VERIFY EXACT ROUTING OF ALL EXPOSED CONDUIT WITH ARCHITECT PRIOR TO INSTALLING.
 - E) ALL UNDERGROUND CONDUITS SHALL BE PVC SCHEDULE 40 (UNLESS NOTED OTHERWISE) AT A MINIMUM DEPTH OF 24" BELOW GRADE
 - F) ALL CONDUIT ONLY (C.O.) SHALL HAVE PULL ROPE.
 - G) CONDUITS RUN ON ROOFS SHALL BE INSTALLED ON 4x4 REDWOOD SLEEPERS, 6'-0" ON CENTER, SET IN NON-HARDENING MASTIC.
- 3. ALL WIRE AND CABLE SHALL BE COPPER, 600 VOLT, #12 AWG MINIMUM UNLESS SPECIFICALLY NOTED OTHERWISE ON THE DRAWINGS. CONDUCTORS #10 AWG AND SMALLER SHALL BE SOLID. CONDUCTORS #8 AWG AND LARGER SHALL BE STRANDED. TYPE THHN INSULATION USED UNLESS CONDUCTORS INSTALLED IN CONDUIT EXPOSED TO WEATHER, IN WHICH CASE TYPE THWN INSULATION SHALL BE USED.
- 4. PROVIDE GALVANIZED COATED STEEL BOXES AND ACCESSORIES SIZED PER CODE TO ACCOMMODATE ALL DEVICES AND WIRING.
- 5. DUPLEX RECEPTACLES SHALL BE SPECIFICATION GRADE WITH WHITE FINISH (UNLESS NOTED BY ENGINEER), 20 AMP, 125 VOLT, THREE WIRE GROUNDING TYPE, NEMA 5-20R. MOUNT RECEPTACLE AT +12" ABOVE FINISHED FLOOR UNLESS OTHERWISE INDICATED ON DRAWINGS OR IN DETAILS. WEATHERPROOF RECEPTACLES SHALL BE GROUND FAULT INTERRUPTER TYPE WITH SIERRA #WPD-8 LIFT COVERPLATES.
- 6. TOGGLE SWITCHES SHALL BE 20 AMP, 120 VOLT AC, SPECIFICATION GRADE WHITE (UNLESS NOTED OTHERWISE) FINISH. MOUNT SWITCHES AT +48" ABOVE FINISHED FLOOR.
- 7. PANELBOARDS SHALL BE DEAD FRONT SAFETY TYPE WITH ANTI-BURN SOLDERLESS COMPRESSION APPROVED FOR COPPER CONDUCTORS, COPPER BUS BARS, FULL SIZED NEUTRAL BUS, GROUND BUS AND EQUIPPED WITH QUICK-MAKE QUICK-BREAK BOLT-IN TYPE THERMAL MAGNETIC CIRCUIT BREAKERS. MOUNT TOP OF THE PANELBOARDS AT 6'-3" ABOVE FINISHED FLOOR. PROVIDE TYPE WRITTEN CIRCUIT DIRECTORY.
- 8. ALL CIRCUIT BREAKERS, MAGNETIC STARTERS AND OTHER ELECTRICAL EQUIPMENT SHALL HAVE AN INTERRUPTING RATING NOT LESS THAN MAXIMUM SHORT CIRCUIT CURRENT TO WHICH THEY MAY BE SUBJECTED.
- 9. GROUND RODS SHALL BE COPPER CLAD STEEL, 5/8" ROUND AND 10' LONG. COPPERWELD OR APPROVED EQUAL.

INSTALLATION:

- 1. PROVIDE SUPPORTING DEVICES FOR ALL ELECTRICAL EQUIPMENT, FIXTURES, BOXES, PANEL, ETC., SUPPORT LUMINARIES FROM UNDERSIDE OF STRUCTURAL CEILING, EQUIPMENT SHALL BE BRACED TO WITHSTAND HORIZONTAL FORCES IN ACCORDANCE WITH STATE AND LOCAL CODE REQUIREMENTS. PROVIDE PRIOR ALIGNMENT AND LEVELING OF ALL DEVICES AND FIXTURES.
- 2. CUTTING, PATCHING, CHASES, OPENINGS: PROVIDE LAYOUT IN ADVANCE TO ELIMINATE UNNECESSARY CUTTING OR DRILLING OF WALLS, FLOORS CEILINGS, AND ROOFS. ANY DAMAGE TO BUILDING STRUCTURE OR EQUIPMENT SHALL BE REPAIRED BY THE CONTRACTOR. OBTAIN PERMISSION FROM THE ENGINEER BEFORE CORING.
- 3. IN DRILLING HOLES INTO CONCRETE WHETHER FOR FASTENING OR ANCHORING PURPOSES, OR PENETRATIONS THROUGH THE FLOOR FOR CONDUIT RUNS, PIPE RUNS, ETC., IT MUST BE CLEARLY UNDERSTOOD THAT TENDONS AND/OR REINFORCING STEEL WILL NOT BE DRILLED INTO, CUT OR DAMAGED UNDER THE CIRCUMSTANCES.
- 4. LOCATION OF TENDONS AND/OR REINFORCING STEEL ARE NOT DEFINITELY KNOWN AND THEREFORE, MUST BE SEARCHED FOR BY

APPROPRIATE METHODS AND EQUIPMENT VIA X-RAY OR OTHER DEVICES THAT CAN ACCURATELY LOCATE THE REINFORCING AND/OR STEEL TENDONS.

5. PENETRATIONS IN FIRE RATED WALLS SHALL BE FIRE STOPPED IN ACCORDANCE WITH THE REQUIREMENTS OF THE C.B.C.

PROJECT CLOSEOUT:

1. UPON COMPLETION OF WORK, CONDUCT CONTINUITY, SHORT CIRCUIT, AND FALL POTENTIAL GROUNDING TESTS FOR APPROVAL. SUBMIT TEST REPORTS TO PROJECT MANAGER. CLEAN PREMISES OF ALLS DEBRIS RESULTING FROM WORK AND LEAVE WORK IN A COMPLETE AND UNDAMAGED CONDITION.

2. PROVIDE PROJECT MANAGER WITH ONE SET OF COMPLETE ELECTRICAL "AS INSTALLED" DRAWINGS AT THE COMPLETION OF THE JOB, SHOWING ACTUAL DIMENSIONS, ROUTINGS AND CIRCUITS.

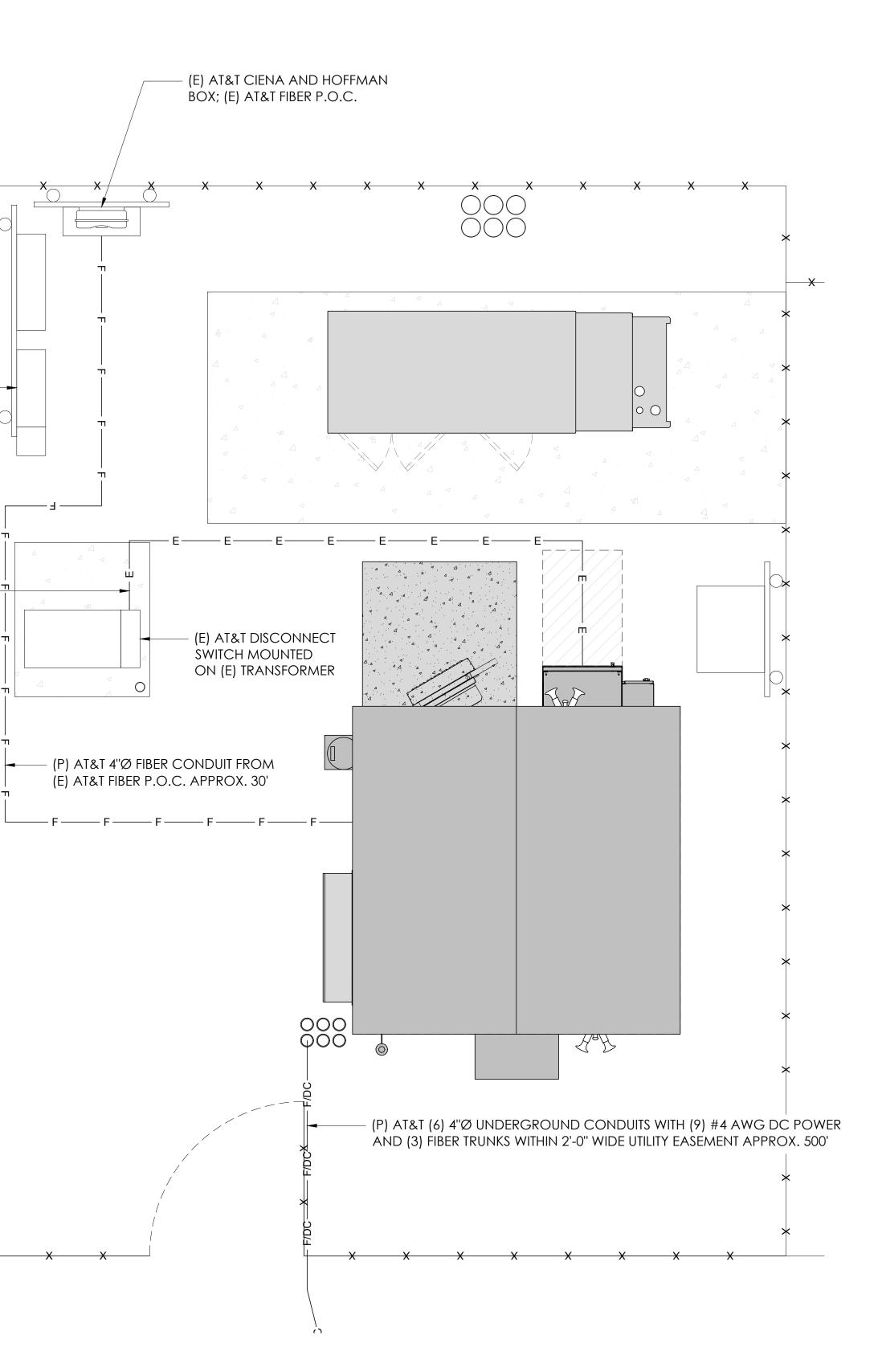
3. ALL BROCHURES, OPERATING MANUALS, CATALOG, SHOP DRAWINGS, ETC., SHALL BE TURNED OVER TO OWNER AT JOB COMPLETION.

APPLICANT:	Source Source 5005 EXECUTIVE PARKWAY SAN RAMON, CA 94583										
VENDOR:	P. MARSHALL & ASSOCIATES A CENTERLINE COMMUNICATIONS COMPANY 1000 HOLCOMB WOODS PKWY. STE 210 ROSWELL, GA 30076 OFFICE (678) 280-2325										
SITE INFORMATION:	CCLO5855 SEAHAWK RANCH I MEYN ROAD HALF MOON BAY, CA 94019 FA#: 15974410 PACE#: MRSFR097724 PT#: 3701A16VYQ										
	BH IIII										
DESIGN RECORD:	DATE DESCRIPTION 11/06/23 ISSUED FOR 90%ZD'S 12/06/24 ISSUED FOR 95%ZD'S 01/31/24 ISSUED FOR 95%ZD'S										
PROFESSIONAL STAMP:	It is a violation of law for any persons, unless they are acting under the direction of a licensed professional engineer, to alter this document										
SHEET TITLE:	E-1										
SHEET NAME:	ELECTRICAL NOTES										

(E) AT&T 200AMP PPC W/ GENPLUG -

(P) AT&T 4''Ø POWER CONDUIT FROM -(E) AT&T POWER P.O.C. APPROX. 20'

ELECTRICAL SITE PLAN N.T.S.



A A A A A A A A A A A A A A A A A A A	APPLICANT:	Solution Solution 5005 EXECUTIVE PARKWAY SAN RAMON, CA 94583
	VENDOR:	P. MARSHALL & ASSOCIATES ✓ A CENTERLINE COMMUNICATIONS COMPANY 1000 HOLCOMB WOODS PKWY. STE 210 ROSWELL, GA 30076 OFFICE (678) 280-2325
	SITE INFORMATION:	CCLO5855 SEAHAWK RANCH
		PACE#: MRSFR097724 PT#: 3701A16VYQ
	DESIGN RECORD:	TE DESCRIPTION INT. 5/23 ISSUED FOR 90%ZD'S BH 5/24 ISSUED FOR 95%ZD'S SMR 5/24 ISSUED FOR 95%ZD'S SMR 1/24 ISSUED FOR 95%ZD'S SMR 1/24 ISSUED FOR 95%ZD'S SMR
		REV DATE A 11/06/23 B 12/06/24 C 01/31/24
	SHEET TITLE: PROFESSIONAL STAMP:	It is a violation of law for any persons, unless they are acting under the direction of a licensed professional engineer, to alter this document
24"x36" SCALE: $1/2$ " = 1'-0" 11"x17" SCALE: $1/4$ " = 1'-0" 2' 1' 0" 2'	SHEET NAME:	ELECTRICAL SITE PLAN

NOTES:

- 1. ALL WORK TO CONFORM TO N.E.C. LATEST STATE ADOPTED EDITION.
- 2. LABEL SERVICE DISCONNECT WITH A RED TAG.
- 3. ALL GFCI RECEPTACLES TO HAVE A DEDICATED GROUND WIRE.
- 4. EQUIPMENT TERMINATION LUGS AND CONDUCTORS ARE RATED AT A MINIMUM OF 75°C.
- 5. CONDUIT REQUIREMENTS - UNDERGROUND PVC (SCH 40 OR 80) - INDOOR: EMT (RGS IN TRAFFIC AREAS) - Outdoor (ABOVE GRADE): RGS
- 6. LIGHTING IS DESIGNED AND INSTALLED BY SHELTER MANUFACTURER.

ABBREVIATIONS:

3CW	BARE COPPER WIRE
BTS	BASE TRANSCEIVER STATION
С	CONDUIT
(E)	EXISTING
ĒĠ	EQUIPMENT GROUND
(F)	FUTURE
ACP	FIRE ALARM CONTROL PANEL
GEN	GENERATOR
G	ISOLATED GROUND
MC	INTERMEDIATE METAL CONDUIT
FMC	LIQUID TIGHT FLEXIBLE METAL CONDUIT
МСМ	MILLION CIRCULAR MILLS
MI	MECHANICAL INTERLOCK
MP&S	SEE MECHANICAL PLANS &
	SPECIFICATIONS
(N)	(P)
NEMA	NATIONAL ELECTRICAL
	MANUFACTURER'S ASSOCIATION
NL	NIGHT LIGHT - FIXTURE TO BE
	UNSWITCHED
PFB	PROVISION FOR FUTURE BREAKER
PVC	POLYVINYL CHLORIDE CONDUIT
(R)	RELOCATE
RG	RELAY TO MONITOR GENERATOR POWER
RU	RELAY TO MONITOR UTILITY POWER
TYP	
JON	
WP	
GFCI	GROUND FAULT CIRCUIT INTERRUPTER
NOTE:	SYMBOLS INDICATED ABOVE MAY NOT
	NECESSARILY APPEAR AS PART OF THESE
	DRAWINGS IF NOT REQUIRED.

VOLTA	GE: 120/	240V, 1-PHASE, 3W, 2	MOUNTING: SURFACE											
MAINC	CB: 2P/2	00A											Ν	EMA: 1
						ILC	Ра	nel				LOCATION:	@ LEAS	E AREA
VOLT	AMPS	~							ш		VOLT AMPS			
PHASE	PHASE	DESCRIPTION	POLE	BKR	CKT				CKT	BKR	POLE	DESCRIPTION	PHASE	PHASE
Α	В					A		В					А	В
2150		RECTIFIERS 1&2	2	30	1				2	3	2	RECTIFIERS 11&12	2150	
	2150				3			•	4			(FUTURE)		2150
2150		RECTIFIERS 3&4	2	30	5				6	3	2	RECTIFIERS 13&14	2150	
	2150				7			•	8			(FUTURE)		2150
2150		RECTIFIERS 5&6	2	30	9	•			10	3	2	RECTIFIERS 15&16	2150	
	2150				11			•	12			(FUTURE)		2150
2150		RECTIFIERS 7&8	2	30	13				14			SPACE		
	2150				15			—	16			SPACE		
2150		RECTIFIERS 9&10	2	30	17				18			SPACE		
	2150				19			•	20			SPACE		
					21				22			SPACE		
					23			•	24			SPACE		
1400		HVAC	2	25	25				26	20	1	LIGHT & RECEPTACLE	560	
	1400				27			•	28	20	1	BATTERY CHARGER		360
180		GFCI	1	20	29				30	20	1	BATTERY HEATER	480	
12330	12150					VA	./LI	INE					7490	6810
PHA	SEA =	19820) VA							PHAS	SE B =	18960	VA	
CONNE	ECTED LO	AD:			38780	VA								

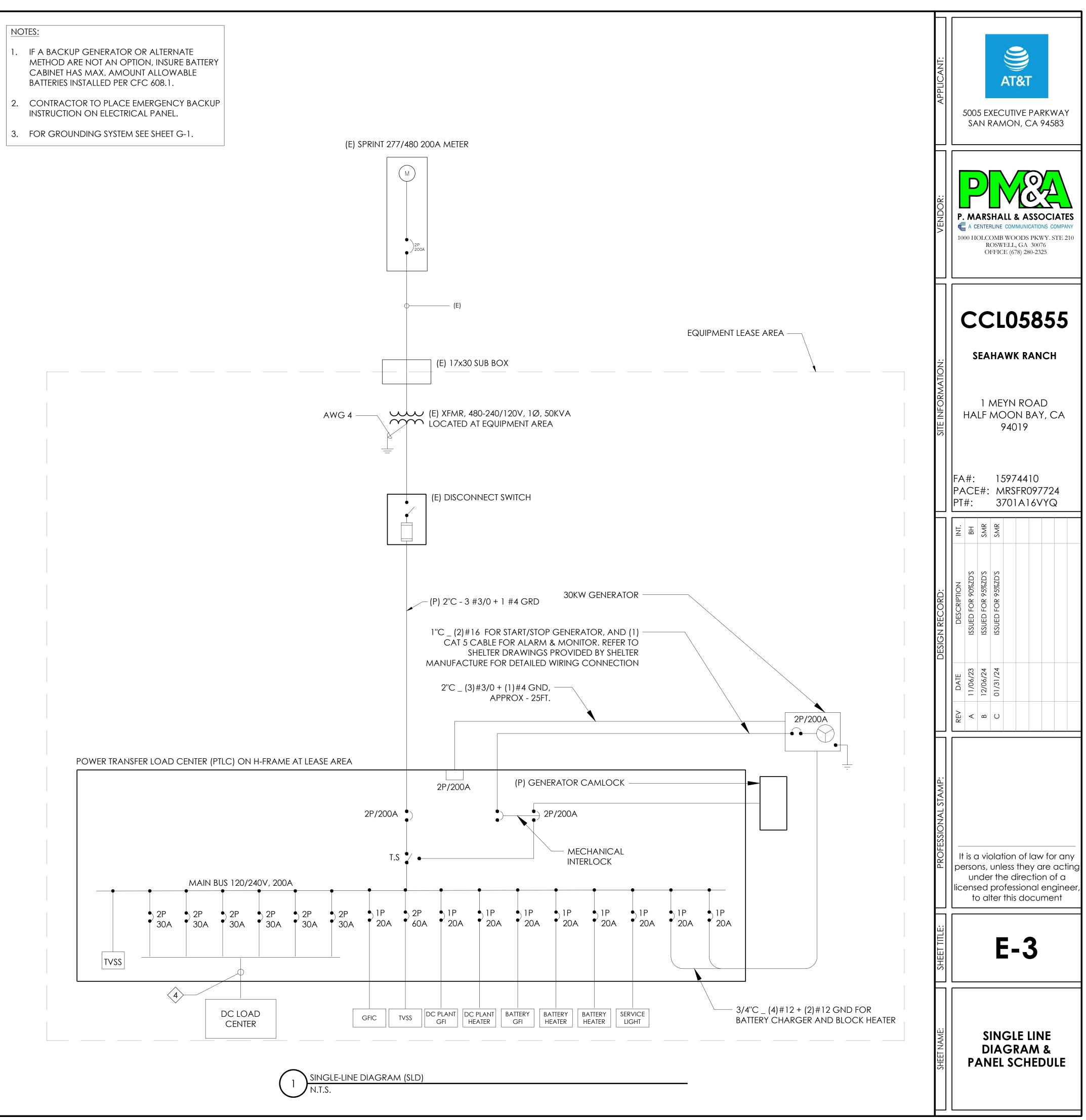
CONNECTED AMPS:

162 A

NOTES:

1. THIS PANEL IS PROVIDED AND INSTALLED BY VAULT MANUFACTURER 2. LIGHTING, DUPLEX RECEPTACLE, G.F.I ARE DESIGNED AND INSTALLED BY VAULT MANUFACTURER.

AC PANEL SCHEDULE



ATTACHMENT D



COUNTY OF SAN MATEO - PLANNING AND BUILDING DEPARTMENT



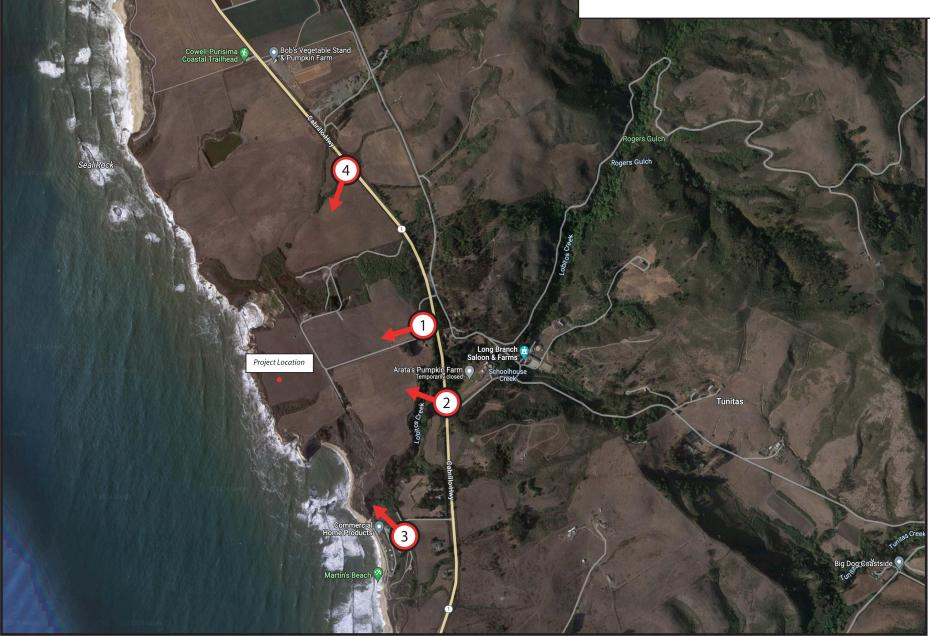








CCL05855 Seahawk Ranch 1 Meyn Road, Half Moon Bay, CA Photosims Produced on 1-26-2024





Shot Point Map